

**Steeple Renewables Project** 

Appendix 7.3: Habitat report



## **Issuing office**

3 Brunel House | Hathersage Park | Station Approach | Hathersage | Derbyshire | S32 1DP T: 01433 651869 | W: www.bsg-ecology.com | E: info@bsg-ecology.com

Client	Renewable Energy Systems Ltd
Project	Steeple Renewables Project
Version	FINAL
Project number	P22-761

	Name	Position	Date
Originated	Emily McVean	Senior Ecologist	13 June 2024
Reviewed	Jim Gillespie	Director	20 March 2012
Approved for issue to client	Jim Gillespie	Director	22 August 2024
Issued to client	Emily McVean	Senior Ecologist	22 August 2024
Updated	Emily McVean	Senior Ecologist	14 November 2024
Approved for issue to client	Daniel Foster	Principal Ecologist	21 November 2024
Issued to client	Emily McVean	Senior Ecologist	22 November 2024

#### **Disclaimer**

This report is issued to the client for their sole use and for the intended purpose as stated in the agreement between the client and BSG Ecology under which this work was completed, or else as set out within this report. This report may not be relied upon by any other party without the express written agreement of BSG Ecology. The use of this report by unauthorised third parties is at their own risk and BSG Ecology accepts no duty of care to any such third party.

BSG Ecology has exercised due care in preparing this report. It has not, unless specifically stated, independently verified information provided by others. No other warranty, express or implied, is made in relation to the content of this report and BSG Ecology assumes no liability for any loss resulting from errors, omissions or misrepresentation made by others.

Any recommendation, opinion or finding stated in this report is based on circumstances and facts as they existed at the time that BSG Ecology performed the work. The content of this report has been provided in accordance with the provisions of the CIEEM Code of Professional Conduct. BSG Ecology works where appropriate to the scope of our brief, to the principles and requirements of British Standard BS42020.

Nothing in this report constitutes legal opinion. If legal opinion is required the advice of a qualified legal professional should be secured. Observations relating to the state of built structures or trees have been made from an ecological point of view and, unless stated otherwise, do not constitute structural or arboricultural advice



## **Contents**

1	Introduction	2
2	Methods	3
3	Results and summary interpretation	7
4	References	7
5	Appendices	Error! Bookmark not defined.
6	Figures	Error! Bookmark not defined.
7	Photographs	10
Ар	pendix 7.3.1: Notable plant records	15
Аp	pendix 7.3.2: Botanical survey results	16
Ар	pendix 7.3.3: Preliminary hedgerow condition assessment results	27
Δn	nendix 7 3 4: Ditch assessment results	30

1



## 1 Introduction

- 1.1 This report is a technical appendix to accompany the Preliminary Environmental Information Report (PEIR) Chapter 7: Ecology and Biodiversity and includes the following information:
  - Methods.
  - Results including relevant Figures, and summary interpretation.
- 1.2 For ease of reference the following will be terms referred to within this report to define areas within the Site:
  - Proposed Solar Areas: areas within the Site which have been provisionally identified for locating the solar panels, battery storage and other associated infrastructure.
  - Biodiversity Mitigation Areas (Eastern and Western): areas of the Site that would not be used for development, and provisionally identified for use as biodiversity mitigation and enhancement.
  - The Site: collectively including the Proposed Solar Areas and Biodiversity Mitigation Areas

2



#### 2 **Methods**

## **Desk study**

- 2.1 The Multi-Agency Geographic Information for the Countryside database (MAGiC) (Defra, 2024) was accessed on 18 March 2024 to identify areas listed on the priority habitat inventory, Ancient Semi-Natural Woodlands (ASNWs), and Planted Ancient Woodland Sites (PAWS) within 2 km of the Site boundary. In addition, the desk study included a review of freely available on-line aerial photographs and maps (Bing Maps, 2024).
- 2.2 Other sources such as the Nottinghamshire Local Biodiversity Action Plan (LBAP) have also been reviewed to identify habitats of local importance (Nottinghamshire Biodiversity Action Group, 2020). A data search for records of notable species, including plants, within 2 km of the Site was requested from Nottinghamshire Biological and Geological Records Centre (NBGRC) and Lincolnshire Environmental Records Centre (LERC) in March 2024. These records have been reviewed and references where relevant.

## Field survey

## Preliminary Habitat Survey

- The Site was walked over on 29 and 31 January, and the 12, 13, and 14 February 2024 to identify 2.3 and map preliminary habitat types or features and list dominant and notable plant species present. Detailed botanical survey was not undertaken at this time (targeted botanical surveys were instead undertaken during summer, when plants are more likely to be visible, further details are provided below).
- 2.4 The habitat survey was undertaken with reference to UK Habitat Classification system (UKHab Ltd, 2023) and adapted to include habitat types used for biodiversity assessments (as defined in Natural England, 2024a). The habitats mapped are shown on Figures 7.3.1 to 7.3.5.
- 2.5 The Site was also searched for signs of invasive non-native plants such as Japanese knotweed Reynoutria japonica and Himalayan balsam Impatiens glandulifera.

## **Grassland Survey**

- 2.6 Botanical survey was undertaken of grassland and margin habitats on 16 and 21 May 2024, and between 16 and 19; and 23 and 25 July 2024. Weather was clear and dry except for 16 May,16 and 23 July, where intermittent rain was encountered.
- 2.7 Quadrat samples (1 m<sup>2</sup>) were collected to represent plots of grassland and marginal habitats across the Site. A total of 106 quadrat samples were taken. The vascular plant species that were present within each quadrat were identified to species level (based on vegetative characters where appropriate), and an abundance scale1 of cover of plant species within each quadrat was recorded along with the percentage of bare ground, cover of mosses, and the sward height. The information collected during the survey was used to establish the baseline habitat type and condition.

#### Arable Field Margin Classification

Many of the cropland fields are bordered by grassy margins. 'Arable field margins' are a priority 2.8 habitat in line with Sections 40 and 41 of the Natural Environment and Rural Communities Act (2006). Based on definitions provided in Biodiversity Reporting and Information Group (2011) and UKHab Ltd (2023) a grassy margin has been classed as an 'arable field margin' (and thus a priority habitat) if it meets all of these three criteria:

<sup>&</sup>lt;sup>1</sup> With cover of plants being translated to the following scale:

 $<sup>91-100\% = 10 \</sup>dots 76-90\% = 9 \dots 51-75\% = 8 \dots 34-50\% = 7 \dots 26-33\% = 6 \dots 11-25\% = 5 \dots 4-10\% = 4 \dots < 4\%$  (many individuals) =  $3 \dots < 4\%$  (several individuals) =  $2 \dots < 4\%$  (few individuals) =  $1 \times 100\% = 10 \dots 11-25\% = 10 \dots 11-25\%$ 



- The margin is more than 2 m wide (typically no more than 12 m wide, and does not occupy the entire field).
- The margin is adjacent to a field that is in an arable crop rotation.
- The margin is managed specifically to provide benefits for wildlife.
- 2.9 The first two criteria have been determined from the habitat survey. The third criterion has been determined with reference to active agri-environment schemes covering the land (as published by Defra, 2024). Liaison with the farm tenants has been undertaken where possible to confirm the status of the field margins that fall within agri-environment agreements. If a margin is under an active agreement, it has been assumed to be managed to provide benefits to wildlife and thus meet the third criteria.
- 2.10 Each of the margins that meet these three criteria will be placed into one of the subcategories described in UKHab Ltd (2023) based on botanical survey information.
- 2.11 Grassy margins that do not meet the criteria above have been classed as a grassland broad habitat type (e.g. modified grassland or other neutral grassland, based on botanical survey information).

## Hedgerow Survey

- A preliminary assessment of hedgerows has been undertaken based on information collected by the arboricultural surveys and the preliminary habitat surveys. This preliminary assessment involved mapping the length of hedgerows and lines of trees according to the UKHab definitions<sup>2</sup> (UKHab Ltd, 2023). The habitat survey data collected by BSG Ecology in April 2024 were referenced to determine whether a dry ditch or bank was present (NB: if a wet ditch was present, this was mapped as a separate ditch feature rather than as a component of the hedgerow, in accordance with the latest guidelines for assessing biodiversity value (Natural England, 2024b).
- 2.13 All hedgerows that the arboricultural surveys identified as having five species or more along their entire length were surveyed by an ecologist to determine if they were species-rich or 'important', as detailed below. This is because the arboricultural survey produced counts of woody species for the entire length of the hedgerow, whereas species richness, in UKhab classifications, is determined by the average number of woody species per 30 m sample section only.
- Assessment of 51 hedgerows, covering 15.5 km of the total 69 km length, was undertaken to inform the habitat survey (see hedgerow reference numbers shown in Appendix 7.3.3 of this report with reference to Figure 7.3.4). Hedgerow surveys were undertaken with reference to the Hedgerow Survey Handbook guidance (Defra, 2007) to determine whether hedgerows may meet the Wildlife and Landscape Criteria defined in The Hedgerow Regulations (1997). The results of this assessment will be provided within the Environmental Statement. Further information was collected to determine condition according to the Statutory Biodiversity Metric. A 30 m representative sample of hedgerow was surveyed for each 100 m length. Where a longer length of hedgerow was present, the number of 30 m samples surveyed was increased to ensure that a sample was taken for every 100 m of hedgerow.
- 2.15 Hedgerows that were not considered to have potential to be species-rich based on the arboricultural surveys (i.e. those that had fewer than five species noted across the entire length) have been assessed based on the arboricultural data to determine their condition. Refer to the consideration of limitations section below for further information.

## Other habitat survey

2.16 Pond condition was assessed in tandem with the great crested newt habitat suitability assessments between mid-April and June 2024 (refer to Appendix 7.10: Great crested newt report). This excludes Littleborough Lagoon in the eastern biodiversity mitigation area, which have not yet been subject to

4

<sup>&</sup>lt;sup>2</sup> The hedgerow lengths mapped for the arboricultural assessment and the ecological assessment may differ due to the different habitat classifications/definitions used. The UKHab definition of these features allows for gaps to be mapped as part of the hedgerow.



- lake condition assessment. Reporting of the pond and lake condition is underway and will be reported in full within the ES; it is currently assumed that waterbodies are in moderate condition for the purpose of this PEIR.
- 2.17 Ditch condition assessments were completed in April 2024 in tandem with the water vole/otter surveys (refer to Appendix 7.9: Otter and water vole report). The ditches were assessed in line with criteria outlined in Natural England (2024a).
- 2.18 The condition of all other habitats (such as scrub, woodlands, urban habitats) was assessed in May 2024 with reference to criteria outlined in Natural England (2024a).

#### Personnel

- 2.19 The initial habitat surveys were undertaken by ecologists Daniel Foster MCIEEM, Emily McVean MCIEEM and Emma Bruce ACIEEM throughout January to July 2024. Daniel, Emily and Emma have 19, 12 and 8 years of experience in environmental assessment respectively. Habitat survey results coordinated and reviewed by Emily, who holds a Level 4 Field Identification Skills Certificate (FISC) certificate<sup>3</sup>, indicating professional standards of botanical identification skills.
- 2.20 Further condition assessments of ponds, hedgerows and grasslands were undertaken by Sidney Vickress, Fiona Shuttle ACIEEM, Emma Bruce ACIEEM and Emily McVean MCIEEM.

## **Consideration of potential limitations**

- 2.21 Further survey work is ongoing and will be reported within the Environmental Statement. This report provides the preliminary findings.
- 2.22 The Figures that support this report have used a previous iteration of the Site boundary which has now been superseded as shown by Figure 1.1 Site Location Plan in the PEIR. The differences between the two boundaries are reasonably minor given the scale of the Site. It is the intention that this habitat report will be updated as the Proposed Development evolves using the updated boundary.
- 2.23 Walkover access was not possible within the demolition zones at West Burton Power Station in the north of the Site. However, the demolition zones amounted to approximately 0.2 ha and were visible to the surveyor from the adjacent land (controlled by National grid and EDF) on 23 July 2024. The restricted walkover access is not considered to pose a significant constraint to the preliminary findings. The remainder of the Site was fully accessible.
- 2.24 Some initial habitat surveys were undertaken outside the optimal botanical survey season (typically considered to be May to September). However, further survey has been undertaken during the optimal season in 2024 to verify the habitat classifications, assess the condition of the habitats (for the Biodiversity Net Gain assessment), and verify the presence of invasive non-native plants. Intermittent rain was encountered on two of the seven botanical quadrat survey days. Surveyors made use of weatherproof recording equipment and retrieved botanical samples to analyse under shelter where necessary to ensure that all species were accurately recorded.
- The majority of trees on Site are considered to be a secondary feature of other habitats (such as hedgerows with trees, woodland, orchard) and therefore have not been subject to condition assessment as 'individual trees' and have not been included in the habitat maps as individual trees. However, photographs and measurements of all hedgerow trees that have stem diameter >7.5 cm at breast height have been collated as part of ground level tree assessments (refer to Appendix 7.7: Bat report) so that trees may be assessed retrospectively, with reference to arboricultural survey data, if needed<sup>4</sup>.

<sup>&</sup>lt;sup>3</sup> Botanical Society of British Isles - Field Identification Skills Certificate.

<sup>&</sup>lt;sup>4</sup> Guidelines require trees within hedgerows to be considered as 'individual trees' if they will be removed (see page 54 of Natural England (2024b)).



- 2.26 Some habitats have not yet been assessed for their ecological condition according to the Statutory Biodiversity Metric (Natural England, 2024a), and have been assumed to be in moderate condition at the time of writing unless stated otherwise (this includes 'other river' habitat, ponds lakes, grasslands). The Environmental Statement will include a complete assessment of all habits.
- 2.27 The condition of hedgerows that are not species-rich has been assessed based on information produced from the aboricultural surveys. This allowed 6 of the 10 condition criteria specified in Natural England (2024b) to be determined. The remaining criteria that could not be determined from the arboricultural survey include:
  - Criterion B1 on basal gaps (spot sampling the hedgerows across the Site shows that hedgerows generally pass this criteria - it has been assumed that the hedgerows pass this criteria unless surveyors have noted evidence to the contrary);
  - Criterion C1 on undisturbed perennial vegetation (however, habitat survey data has been collected on the sizes of field margins adjacent to hedgerows to determine whether this criterion is met);
  - Criterion C2 on nutrient enriched vegetation cover (information has been extrapolated from the survey of hedgerows that were subject to detailed survey to conclude that although indicators of nutrient enrichment were present in the herb layers, these were rarely sufficient to cause failure under this criterion, so it has been anticipated that hedgerows pass this criterion unless evidence has been noted to the contrary); and
  - Criterion D2 on damaging activities (due to the rural nature of the Site and the current management regime, no hedgerows were observed have damage sufficient to compromise this criterion, and all hedgerows meet this criterion).

6

2.28 Overall, no significant limitation to the characterisation and assessment of habitats has been identified in the context of informing the Preliminary Environmental Information Report (PEIR).



## 3 Results and summary interpretation

## **Desk study**

## Priority habitats

- 3.1 Several priority habitats that are on the Priority Habitat Inventory may be present within the Site including:
  - Traditional orchard one area of traditional orchard is listed on the Natural England Priority Habitat Inventory as within the Site boundary and its presence has been verified via the field survey (Figure 7.3.2; Photograph 7.3.7).
  - Deciduous woodland one area of deciduous woodland is listed within the Natural England Priority Habitat Inventory as falling within the Site boundary and its presence has been verified (Figure 7.3.2; Photograph 7.3.8).
  - Coastal and Floodplain Grazing Marsh (CFGM) three areas are listed as falling within the Site boundary. These are not considered to be accurate and were found to be cropland / arable fields at the time of the habitat walkover (January 2024). Alternative areas of this habitat type have been identified via field survey (see below).
- In addition, the following priority habitats were recorded during the habitat walkover (also shown on Figure 7.3.2), but do not appear on the Natural England Priority Habitat Inventory. These include:
  - Hedgerows all hedgerows on Site are formed of native species and are considered to meet the criteria for priority habitat, as set out in the priority habitat definitions (BRIG, 2011).
  - CFGM has been recorded adjacent to the River Trent. This area is known to be periodically inundated and is used for pasture (Photograph 7.3.3).
  - Deciduous woodland a further belt of trees is present along an unnamed watercourse in the southwest of the Site, this is considered to be deciduous woodland via the field survey (Photograph 7.3.8).
  - Arable field margins arable field margins are present as described above in paragraphs 1.8– 1.11.
- 3.3 Further survey information will also be collected to determine the extent of the following priority habitat types within the Site:
  - Ponds and standing waters further information is required to ascertain whether the ponds/standing waters meet any priority habitat criteria.

#### Ancient woodland

There are no registered ASNWs, PAWS; or ancient wood pastures within the Site (inferred from the desk study and field survey). The closest ancient woodland is 1.3 km to the east of the Site (Burton Wood) and no ancient woodlands have direct habitat connectivity to the Site via hedgerows, other semi-natural habitat corridors, or footpaths.

#### Local Biodiversity Action Plan

3.5 The following habitats that may be on or adjacent to the Site have been identified as Habitats of Conservation Concern in the Nottinghamshire LBAP, for which LBAP Habitat Action Plans have been developed (last updated March 2008):

7

- Ancient and/or species rich hedgerows
- Arable fields
- Cereal field margins

- Ditches
- Eutrophic standing waters
- Mesotrophic lakes
- Improved grassland



- Lowland wet grassland
- Oak-birch woodland

- Reedbed
- Rivers and streams

#### Notable plant records

- 3.6 The Nottinghamshire Local Wildlife Site (LWS) criteria (Nottinghamshire Local Sites Panel, 2018) allow for any site that supports a Nottinghamshire Rare Plant Register (RPR) species (Wood & Woods, 2021) to be considered tor LWS status.
- 3.7 Species recorded on or near the Site in the last 20 years that are on the Nottinghamshire RPR are presented in Appendix 7.3.1. Twenty-one such plants have been recorded within or near the boundaries of the Site in recent years. None are listed on Schedule 8 of The Wildlife and Countryside Act 1981 (as amended), which would protect the plants from intentional picking, uprooting or destruction.
- 3.8 The majority of these plants are either associated with designated sites just outside the Site (West Burton Meadow LWS, Clarborough Tunnel SSSI) or are described as being associated with ditch, verge, hedgerow, or water features at the field edges within and adjacent to the Site. Rye brome *Bromus secalinus* is the exception, which has been recorded in cereal crops and has an affinity to this habitat it is a nationally vulnerable species but not considered to be scarce in Nottinghamshire (i.e. it is 'scattered' throughout the county in arable fields). Records of this species significantly increased in the county in recent years, from being present in 13 monads<sup>5</sup> in 2013 to 198 monads in 2021 (Wood & Woods, 2013; 2021). Therefore, its presence on Site, which has been verified via field survey, is not considered to be notable as the plant is now scattered across the county and no longer considered scarce.
- 3.9 Notable plant records and field observations are generally restricted to ditch features or field edges or have a location descriptor that confirms they are outside the Site (such as listing the location as Clarborough tunnel or the River Trent). The exception is rye brome; local records exist for field edges, but it was also observed amongst the crops during field survey. The cropland areas are likely to be subject to harvesting and cultivation as part of the normal cropping plans, which may cause temporary disturbances to the distribution in the Site.

## Invasive non-native plant records

3.10 The data search returned records of the following invasive non-native plants within 2 km of the Site: water fern Azolla filiculoides, Canadian waterweed Elodea canadensis, Nuttall's waterweed Elodea nuttallii, New Zealand pigmyweed Crassula helmsii, rhododendron Rhododendron ponticum Japanese knotweed Reynoutria japonica, giant hogweed Heracleum mantegazzianum, and Himalayan balsam Impatiens glandulifera. During the field surveys on the Site, Canadian waterweed was observed within Mother Drain in the east of the Site. No other INNS have been noted within the Site to date.

#### Field survey

## Potential irreplaceable habitats

- 3.11 No irreplaceable habitats have been identified on Site. Irreplaceable habitats are defined in The Biodiversity Gain Requirements (Irreplaceable Habitat) Regulations 2024. This includes veteran and ancient trees.
- 3.12 Mature trees with some veteran features (such as fungal growth, large cavities, deadwood, or broken main stems) were observed within the Site boundary during the preliminary habitat survey. However, these have been assessed by arboricultural specialists and have not been recorded as veteran trees or ancient trees.

1

<sup>&</sup>lt;sup>5</sup> A monad is a 1 km x 1 km grid square



## Habitat descriptions

3.13 The type, extent and distribution of habitats within the Site were mapped during the habitat survey work and are shown on Figures 7.3.1 to 7.3.6. Table 7.3.1 presents summaries of the habitats found at the Site.

Table 7.3.1: Summary of the habitats present at the Site

Habitat	Description	Relevant ecological legislation and policy	Statutory Biodiversity Metric distinctiveness (and score)
Priority Habitats			
Arable Field Margins	The margins of the arable cropland include uncultivated strips of grassland of ca. 2 to 12 m width. Margins are generally dominated by tussocky, coarse grasses. Some of the margins are considered to be managed for the benefit of wildlife and therefore have been classed as the priority habitat.	S41 <sup>6</sup> , NPPF <sup>7</sup> , Environment Act 2021, Nottinghamshire LBAP	Medium (4)
Coastal and Floodplain Grazing Marsh	An area in the east of the Site, adjacent to the River Trent, was inundated with floodwater in February 2024, but floodwater had receded by March 2024. An artificial levee is within this part of the Site and it is anticipated that floodwater may occasionally extend to this during times of spate. The area is subject to sheep grazing. Localised patches of wetland species are present (such as tufted hair-grass Deschampsia cespitosa and rushes Juncus spp.). The majority of grassland areas are characteristic of modified grassland. A single ditch is present in this area, and a large lake with a slipway and pipework has been created within the last 60 years <sup>8</sup> . The area can be considered to meet the definition of CFGM (BRIG, 2011), but it is a poor example of this priority habitat owing to the lack of topological diversity that would result in wet depressions or extensive ditch systems.	S41, NPPF, Environment Act 2021	High (6)
Hedgerows	Following ground truthing of the preliminary assessment, a total of 66 km of hedgerows are assessed to be within the Site <sup>9</sup> and likely qualify as priority habitat.  The following types of hedgerows have been observed:  • native hedgerow • native hedgerow associated with a ditch or bank • native hedgerows with trees • native hedgerows with trees • native hedgerows with trees associated with a ditch or bank • species-rich native hedgerow • species-rich native hedgerow - associated with bank or ditch • species-rich native hedgerow with trees • species-rich native hedgerow with trees - associated with bank or ditch • line of trees	S41 NPPF, Environment Act 2021, Hedgerow Regulations 1997	Low to Very High (2-8)

<sup>&</sup>lt;sup>6</sup> Section 41 of the Natural Environment and Rural Communities (NERC) Act 2006

1

<sup>&</sup>lt;sup>7</sup> National Planning Policy Framework

<sup>&</sup>lt;sup>8</sup> The feature is shown on aerial imagery from 1985 (Google and Image Landsat / Copernicus, 1985), but not shown on OS maps from 1955-1959 (OS, 1969).

<sup>&</sup>lt;sup>9</sup> Note that in the Scoping Report the length of hedges was reported as 88 km as opposed to 66 km. This is because at the time of producing the Scoping Report, a larger Site boundary was assessed, and some open ditch features were interpretated as hedgerow features during preliminary mapping before ground truthing was completed.



Habitat	Description	Relevant ecological legislation and policy	Statutory Biodiversity Metric distinctiveness (and score)
	Further assessment is needed to determine whether hedgerows qualify as 'important' under the Hedgerow Regulations 1997.  The majority of hedgerows (90%) are assessed as species-poor, particularly those in the centre and east of the Site. Higher distinctiveness hedgerows are present as species-rich hedgerows (with trees and/or associated with a ditch/bank). The hedgerows are typically formed of hawthorn, blackthorn with other native species such as ash, elder and/or field maple. Although trees are present in many of the hedgerows, few are present at intervals of less than 50 m, so are not classed as 'hedgerow with tree' habitat.		
Traditional orchard	A parcel of traditional orchard is shown on the Priority Habitat Inventory within the west of the Site and confirmed via field survey. The orchard includes ca. 40 mature apple <i>Malus</i> spp. and pear <i>Pyrus</i> spp. trees with irregular 8-15 m spacings, and with modified grassland below. The grassland has signs of grazing; poaching damage was evident during the March 2024 survey. The habitat appears to be traditionally managed and trees have features such as rot holes and deadwood (but were not assessed to be ancient or veteran trees).	S41 NPPF, Environment Act 2021,	High (6)
Woodlands (priority and non-priority)	Lowland mixed deciduous woodland is present within the Site and is considered to be a priority habitat. One parcel of lowland mixed deciduous woodland is present in the southeast of the Site ('Fenton Gorse'). Another band of trees ca. 10 m width and 1 km length is present in the southwest of the Site on the banks of an unnamed watercourse. Other woodlands are considered to be plantation and not priority habitat ('broadleaved woodland; other'). Woodland is generally formed of copses, 'gorses', and shelter belts. Shelter belt planting has been classed as plantation woodland (which is not considered to qualify as not a priority habitat). Woodlands are generally surrounded by arable land and have signs of being occasionally flailed to prevent encroachment into cropland.  No ancient woodland is in the Site or within 1 km of the boundary.	S41, NPPF, Environment Act 2021, Nottinghamshire LBAP	Medium – High (4-6)
Eutrophic standing water	Littleborough Lagoon, large waterbody (>35,000 m² area), is present in the east of the Site, adjacent to the River Trent, and may get inundated with floodwater periodically, which is likely to increase nutrient levels. The waterbody requires further assessment to determine whether it is likely to be a priority habitat. It is assessed to have the lake typology of 'high alkalinity lake' based on the Lakes Portal hosted by the UK Centre for Ecology & Hydrology (2024). This may precautionarily be considered equivalent to the priority habitat 'eutrophic standing water'	S41, NPPF, Environment Act 2021	Medium to High (4-6)
Other habitats			
Cropland	The majority of the Site is formed of arable cropland (primarily cereal and non-cereal crops).  A small number of fields appeared to be sown with a game cover mix or similar over winter (including mustard species and sunflowers) but had become dominated by ruderal species during the summer surveys. Refer to 'ruderal vegetation and tall forbs'	Nottinghamshire LBAP	Low (2)

2



Habitat	Description	Relevant ecological legislation and policy	Statutory Biodiversity Metric distinctiveness (and score)
	below. A handful of fields appeared to be sown for productive grasses, and historic aerial imagery indicates that this is done in rotation with cereal crops, and therefore these have been classed as temporary grass and clover ley.		
Modified grassland	Some of the fields in the agricultural areas appear to be managed as pasture (Photograph 7.3.14). The habitat is modified grassland, based on the diversity and species composition. Further botanical survey information is provided in Appendix 7.3.2 (refer to quadrats A11 to A14, C07 to C10, E18 to E25, F20 to F22, G4 to G6 and H1 to H3).	Nottinghamshire LBAP	Low (2)
Other neutral grassland	Some areas of species-rich grassland may be present, such as along trackways, verges, and in field corners (Photograph 7.3.16). These areas generally include 9 species or more per square metre. Further botanical survey information is provided in Appendix 7.3.2. The grasslands include common and widespread species.	N/A	Medium (4)
Grassy margins (modified grassland or other neutral grassland)	Grassy margins that are not considered to qualify as the priority habitat (arable field margin) are present around the majority of the fields on Site. These margins vary in width, generally between 2 m and 6 m, and some are used as access tracks for agricultural machinery.  These areas have been classed as either modified grassland or other neutral grassland based on the species diversity and composition (see above).	Nottinghamshire LBAP	Low (2)
Ditches and culverts	Ditches are present across the Site. Preliminary assessments indicate that 13 km of wet ditches are within the Site. It is anticipated that some of these are seasonally wet and are likely to dry over summer. Ditches are generally steep-sided (ca. 45-70° V-cut banks), with water depths of less than 1m.  A proportion of the ditches are large field drains, which due to their size are considered as 'other river' habitat. The ditches enter culverts across the Site, generally to facilitate roads and farm tracks.	Nottinghamshire LBAP	Low – Medium (2-4)
Other Rivers	The large land drains, i.e. the Catchwater drain and Mother Drain, are more than 5 m wide (from banktop to banktop) and do not meet the definition of a ditch (Natural England, 2024b) so have been classed as 'other river' habitat.  Two other rivers are relevant to the Site; these are the Oswald Beck and an unnamed watercourse. These are small streams that had low water depths (ca 10-30 cm during April 2024). The rivers are not considered to qualify as priority habitat based on the field observations and have not been mapped as priority habitat by Natural England (2017a; 2017b). The condition of the rivers will be assessed and reported in the Environmental Statement.	Nottinghamshire LBAP	
Ponds (non- priority)	Two small waterbodies are present within the boundary, which appear to be excavated depressions in the corners of arable fields. The ponds have little to no aquatic vegetation and are shaded by adjacent scrub and trees with turbid water and are not considered to be of high ecological quality (refer to descriptions of Ponds 1 and 3 in Appendix 7.10: Great crested newt report). The ponds would be highly	N/A	Medium (4)

3



Habitat	Description	Relevant ecological legislation and policy	Statutory Biodiversity Metric distinctiveness (and score)
	unlikely to be classified in the top PSYM <sup>10</sup> category ('high') for ecological quality (i.e. having a PSYM score b landscape. The ponds are not known, or considered likely, to support notable species that would cause them to meet the criteria of priority habitat ponds due to having little to no aquatic vegetation and having high shading levels. The ponds are typical of agricultural habitats and are not considered to be		
Scrub	priority habitat.  Pockets of scrub are present across the Site, generally in the corners of fields or adjacent to ditches. Scrub is generally formed of blackthorn, bramble, or a mixture woody native species.	N/A	Medium (4)
Line of trees	One line of semi-mature sycamore trees is present within the south east of the Site, along 57 m of a ditch, with no scrub layer. A second line of trees is present towards the centre of the Site, along a ditch and public bridleway.	N/A	Low (2)
Individual trees	Within the part of the power station that comprises part of the Site, there are 10 individual trees that form part of the landscaped estate. Trees are generally in good condition (one in poor condition) in include species such as ash, sycamore, whitebeam, cherry, alder, and two hybrid black polar trees <i>Populus x canadensis</i> .	N/A	Medium (4)
Ruderal vegetation and tall forbs	Ruderal vegetation and tall forbs are generally in field corners or under pylons where cultivation and mowing is less frequent. Two parcels of this land have been observed where cultivation of an arable field has not taken place. The fields were subject to quadrat survey (refer to Appendix 7.3.2 quadrat references F08, F09, F12, F13 and F14) and identified high proportions of bare ground and ruderal forbs such as broad-leaved dock <i>Rumex obtusifolius</i> , creeping thistle <i>Cirsium arvense</i> , and marsh willowherb <i>Epilobium palustre</i> ,	N/A	Low (2)
Urban habitats	The following urban habitats have been recorded on Site:  Bare ground – such as recently re-profiled areas of ground within agricultural land Developed land; sealed surface – such as surfaced roads or buildings.  Four agricultural buildings have been recorded within the farmland areas of the Site. A further four buildings are within the part of the Site that intersects West Burton Power Station. Further description of buildings, with respect to suitability for fauna, are provided in Appendix 7.7: Bat report.	N/A	Very low – Low (0-2)

## Notable plants and LWS) interests

- 3.14 Rye-brome is listed on the Nottinghamshire Rare Plant Register and was identified on Site. Due to the increased prevalence across the county and lowland areas of Britain (Wood & Wood, 2021), its presence is not considered to be of particular note.
- 3.15 Spiny restharrow *Ononis spinosa* was observed on Site on the verges of a bridleway within the Blue Stocking Lane, Clarborough LWS. It is listed as scarce in Nottinghamshire Rare Plant Register, and

<sup>&</sup>lt;sup>10</sup> PYSM (Predictive SYstem for Multmetrics) is a method for assessing the biological quality of still waters in England and Wales.



near threatened in England (Wood & Wood, 2021). It was most prevalent in the more open verges of the LWS. The LWS were found to be species-rich (average of 12.67 species per m<sup>2</sup>). Further description is provided in Appendix 7.2: Designated Sites.

A plant that is rare in the British Isles (Stace, 2019), but not listed within the latest edition of the Nottinghamshire RPR, was noted within the ditch that forms the Thornhill Drain, Littleborough LWS in April 2024 (within the eastern biodiversity mitigation area, at grid reference SK814828). It was identified as Linton's pondweed *Potamogeton friesii x crispus = P. x lintonii*, which was listed in the first and second editions of the RPR; and NBGRC records indicate that it was recorded west of the Site, in the Chesterfield Canal, in the 1980s.The plant was not observed during June 2024 aquatic invertebrate surveys that were undertaken upstream and downstream of the recorded location.

## Summary of key points

- 3.17 The predominant habitat on the Site is arable cropland, formed of large open fields bounded by native hedgerows, field margins, or drainage ditches. A handful of fields appear to be managed as permanent pasture for sheep or cattle (near the River Trent, in the north of the Site, and in the southwest of the Site) or were grassland ley at the time of the surveys. Wet ditches are more prevalent in the east of the Site, closer to the River Trent, and the large land drains (such as the Catchwater Drain and Mother Drain) are considered to be river/stream habitat based on their width, water flow and their function as tributaries to the River Trent. Two further streams intersect the Site: the Oswald Beck in the north of the Site and an unnamed stream in the south-west of the Site. The River Trent is more than 10 m outside the Site boundary. An area of the Site intersects the West Burton Power Station, which is currently being decommissioned. The power station is currently developed land, grassland (modified grassland/road verges and unmown other neutral grassland plots) with mature and semi-mature individual trees.
- 3.18 Mature trees are present within the hedgerows at sparse intervals, and woodland cover is generally low, covering less than 0.07% of the Site. The woodland generally comprises shelter-belt plantations, and one copse (Fenton Gorse) and belt of trees along a stream that are both considered to be the priority habitat lowland deciduous woodland.
- 3.19 As well as the lowland deciduous woodland, other priority habitats across the Site include: hedgerows, arable field margins, traditional orchard, and coastal and floodplain grazing marsh though the latter is considered to be a poor example of its habitat based on the lack of wet depressions and extensive ditch habitats. Part of this area includes the Littleborough Lagoon, which is considered to be the priority habitat 'eutrophic standing water'.
- 3.20 The traditional orchard in the north of the Site includes ca. 40 mature apple *Malus* spp. and pear *Pyrus* spp. trees enclosed by hedgerows; the grassland below is subject to sheep grazing. Priority habitat arable field margins comprise tussocky grasses, and have been confirmed as being under active management for wildlife by the tenants.
- 3.21 Approximately 69 km of hedgerows are present across the Site. Over 80% of hedgerows are assessed as species-poor, particularly those in the centre and east of the Site. Higher distinctiveness hedgerows are present as species-rich hedgerows, particularly in the northwest of the Site, or as hedgerows with trees or associated with a ditch/bank, which were scattered across the Site. The hedgerows are typically formed of hawthorn and blackthorn, with other native species such as ash, elder and/or field maple. The majority of hedgerows appear to be cut annually in late winter. Further analysis of field data is to be undertaken to determine whether hedgerows may qualify as 'important' under the Wildlife and Landscape Criteria of the Hedgerow Regulations (further hedgerow may be identified as important under the heritage criteria of the regulations but this is not considered as part of the ecological assessments). One line of semi-mature sycamore trees is present within the Site, along 57 m of a ditch, with no scrub layer.
- 3.22 Two small ponds and one lake are present within the Site. The ponds are present as wet depressions in field corners, they are overgrown with trees or scrub and are not considered to be of high ecological quality and are not known to support protected species. Therefore, the ponds are not considered to qualify as priority habitat as they are unlikely to support notable species or exceptional assemblages of species due to the lack of aquatic vegetation, overshading, and visible turbidity. Littleborough

5



Lagoon is over 35,000 m<sup>2</sup> of open water and cited as a LWS (refer to Appendix 7.2: Designated Sites). Observations throughout winter indicate that the lagoon is periodically inundated with floodwater from the River Trent.

- 3.23 Other habitats on Site include: developed land and bare ground such as roads/tracks, farm yards, and buildings; and small pockets of native scrub, ruderal vegetation and tall forbs, which are generally in field corners or under pylons where cultivation and mowing is less frequent.
- 3.24 Notable plant species are generally in offsite designated sites or are confined to field edges and ditches. The invasive non-native species Canadian waterweed was observed within the Mother Drain in the Eastern Biodiversity Mitigation Area.
- 3.25 Overall, the habitats on Site are typical of an agricultural landscape and are representative of the local area. Key habitats of ecological value include the priority habitats, which are mainly confined to field boundaries or biodiversity mitigation areas.

09/01/2025

6



## 4 References

Barton Hyett Associates (2024) Arboricultural Survey Report Steeple Renewables Project. May 2024.

Biodiversity Reporting and Information Group [BRIG] (2011) *UK Biodiversity Action Plan; Priority Habitat Descriptions*. Peterborough: JNCC.

Defra (2007) Hedgerow Survey Handbook 2<sup>nd</sup> Edition. A standard procedure for local surveys in the UK. London: Defra.

Defra (2024) MAGiC map application. Available at: <a href="https://magic.defra.gov.uk/MagicMap.aspx">https://magic.defra.gov.uk/MagicMap.aspx</a> (Accessed: 09 August 2024).

Google and Image Landsat/ Copernicus (1985) *Map Data, dated 31 December 1985 for location 53.33900, -0.759510.* Available at: <a href="https://earth.google.com/web/search/53.33900,+-0.759510">https://earth.google.com/web/search/53.33900,+-0.759510</a> (Accessed:18 November 2024).

Natural England (2017a) *Priority River Habitat - Headwater Areas (England)* [dataset]. Available at: <a href="https://naturalengland-defra.opendata.arcgis.com/datasets/Defra::priority-river-habitat-headwater-areas-england/about">https://naturalengland-defra.opendata.arcgis.com/datasets/Defra::priority-river-habitat-headwater-areas-england/about</a> (Accessed: 11 July 2024).

Natural England (2017b) *Priority River Habitat - Rivers (England)* [dataset]. Available at: <a href="https://naturalengland-defra.opendata.arcgis.com/datasets/Defra::priority-river-habitat-rivers-england/about">https://naturalengland-defra.opendata.arcgis.com/datasets/Defra::priority-river-habitat-rivers-england/about</a> (Accessed: 11 July 2024).

Natural England (2024a) Statutory Biodiversity Metric - Technical Annex 1- Condition Assessment Sheets and Methodology. Version 1.0.2. Available at: <a href="https://www.gov.uk/government/publications/statutory-biodiversity-metric-tools-and-guides">https://www.gov.uk/government/publications/statutory-biodiversity-metric-tools-and-guides</a> (Accessed: 18 November 2024).

Natural England (2024b) *Statutory Biodiversity Metric – User Guide*. Last updated: July 2024. Available at: <a href="https://www.gov.uk/government/publications/statutory-biodiversity-metric-tools-and-guides">https://www.gov.uk/government/publications/statutory-biodiversity-metric-tools-and-guides</a> (Accessed: 18 November 2024).

Natural England (2024c) *Statutory Biodiversity Metric – Calculator Tool.* Version 1.0.3. Available at: <a href="https://www.gov.uk/government/publications/statutory-biodiversity-metric-tools-and-guides">https://www.gov.uk/government/publications/statutory-biodiversity-metric-tools-and-guides</a> (Accessed: 18 November 2024).

UKHab Ltd (2023) *The UK Habitat Classification: Habitat Definitions Version 2.0.* Available at: https://ukhab.org/ (Accessed: 18 November 2024).

Nottinghamshire Biodiversity Action Group (2020) *Nottinghamshire's LBAP*. Available at: <a href="https://nottsbag.org.uk/lbap/">https://nottsbag.org.uk/lbap/</a> (Accessed: 09 July 2024).

Nottinghamshire Local Sites Panel (2018) *Nottinghamshire LWS Handbook: Guidelines for the selection of Local Wildlife Sites in Nottinghamshire Part 2A – Local Wildlife Sites selection criteria: species.* 2<sup>nd</sup> Edition, July 2028.

OS [Ordnance Survey of Great Britain] (1969) *Sheet 104 - Gainsborough - B/\* Edition*. One-inch to the mile maps of Great Britain. Seventh Series, Revised: 1960 to 1968, Reprinted:1969. Reproduced with the permission of the National Library of Scotland.

Stace, C. (2019) New Flora of the British Isles. Fourth Edition. C & M Floristics.

Stroh, P.A., Humphrey, T. A, Burkmar, R.J., Pescott, O.L., Roy, D.B, & Walker, K.J (2023) BSBI Online Plant Atlas 2020. Available at: <a href="https://plantatlas2020.org/">https://plantatlas2020.org/</a> (Accessed: 31 July 2024).



UK Centre for Ecology & Hydrology (2024) *UK Lakes Portal: unnamed Water body ID 32698*. Available at: <a href="https://eip.ceh.ac.uk/apps/lakes/detail.html?wbid=32698">https://eip.ceh.ac.uk/apps/lakes/detail.html?wbid=32698</a> (Accessed: 13 November 2024).

Wood, D. & Woods, M. (2013) Nottinghamshire Vice County 56 Rare Plant Register 1<sup>st</sup> edition. Nottingham: Nottingham City Council.

Wood, D. & Woods, M. (2021) Nottinghamshire Vice County 56 Rare Plant Register 3<sup>rd</sup> edition. Nottingham: Nottingham City Council.

09/01/2025

8



## 5 Figures

(overleaf)

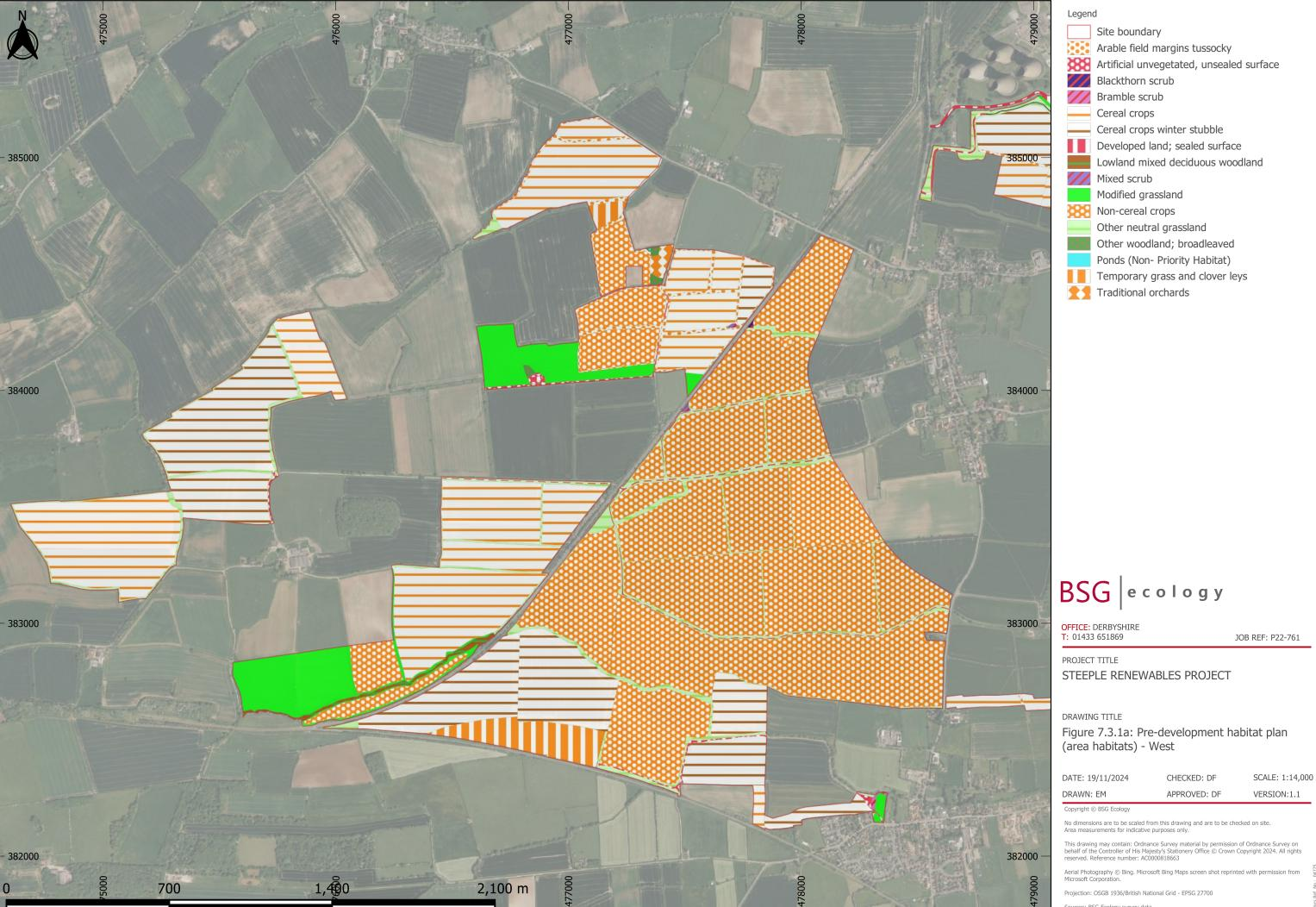
Figure 7.3.1a-b: Pre-development habitat maps

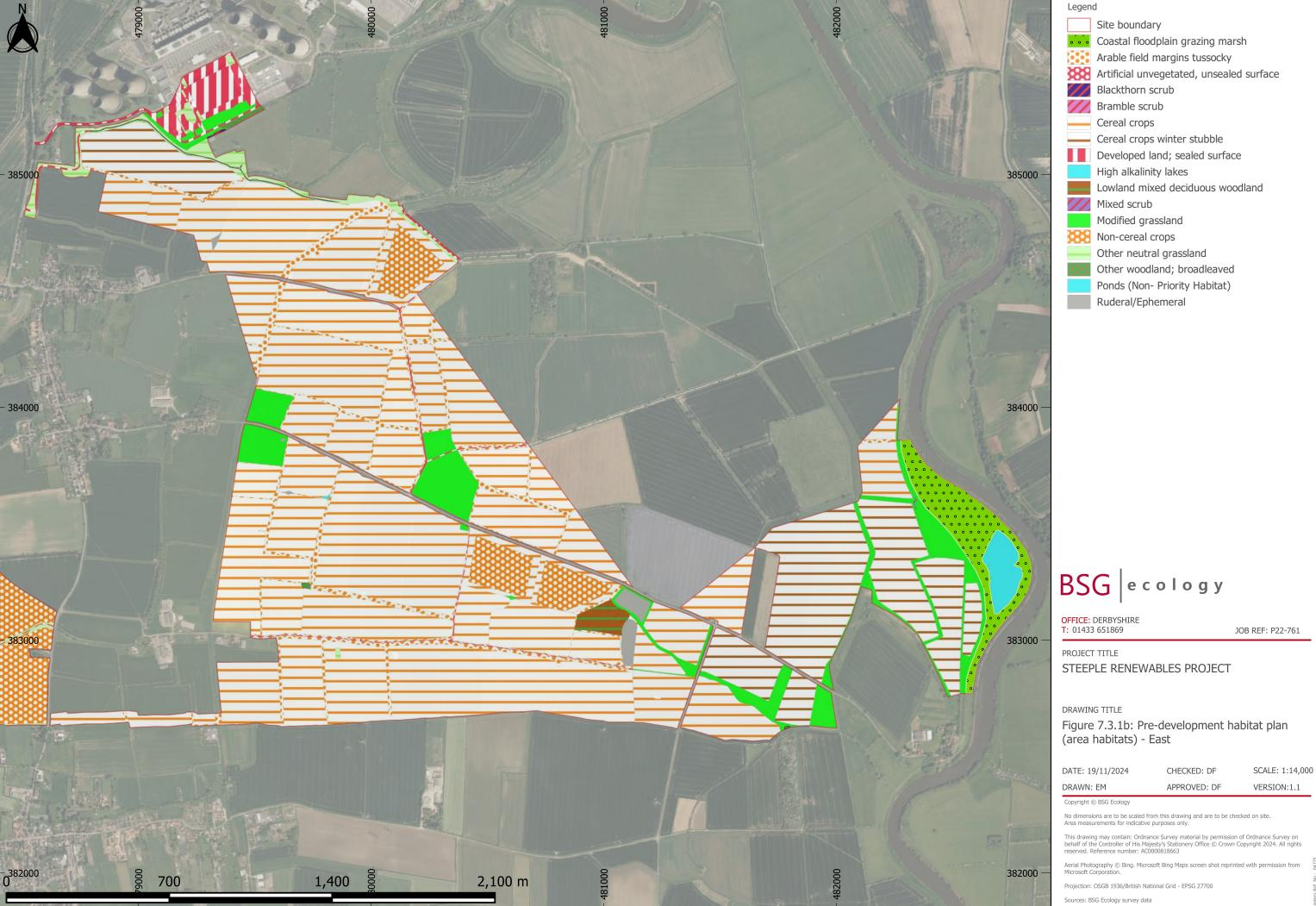
Figure 7.3.2: Priority habitats

Figure 7.3.3: Botanical quadrat locations

Figure 7.3.4a-b: Hedgerows locations

Figure 7.3.5: Ditch and watercourse locations





Legend

Site boundary

Coastal floodplain grazing marsh

Arable field margins tussocky

High alkalinity lakes

Lowland mixed deciduous woodland

Traditional orchards

- - - Hedgerow Priority Habitat

BSG e c o l o g y

OFFICE: DERBYSHIRE T: 01433 651869

JOB REF: P22-761

PROJECT TITLE

STEEPLE RENEWABLES PROJECT

DRAWING TITLE

Figure 7.3.2: Priority Habitats

DATE: 19/11/2024

CHECKED: DF

VERSION:1.1

SCALE: 1:26,000

APPROVED: DF

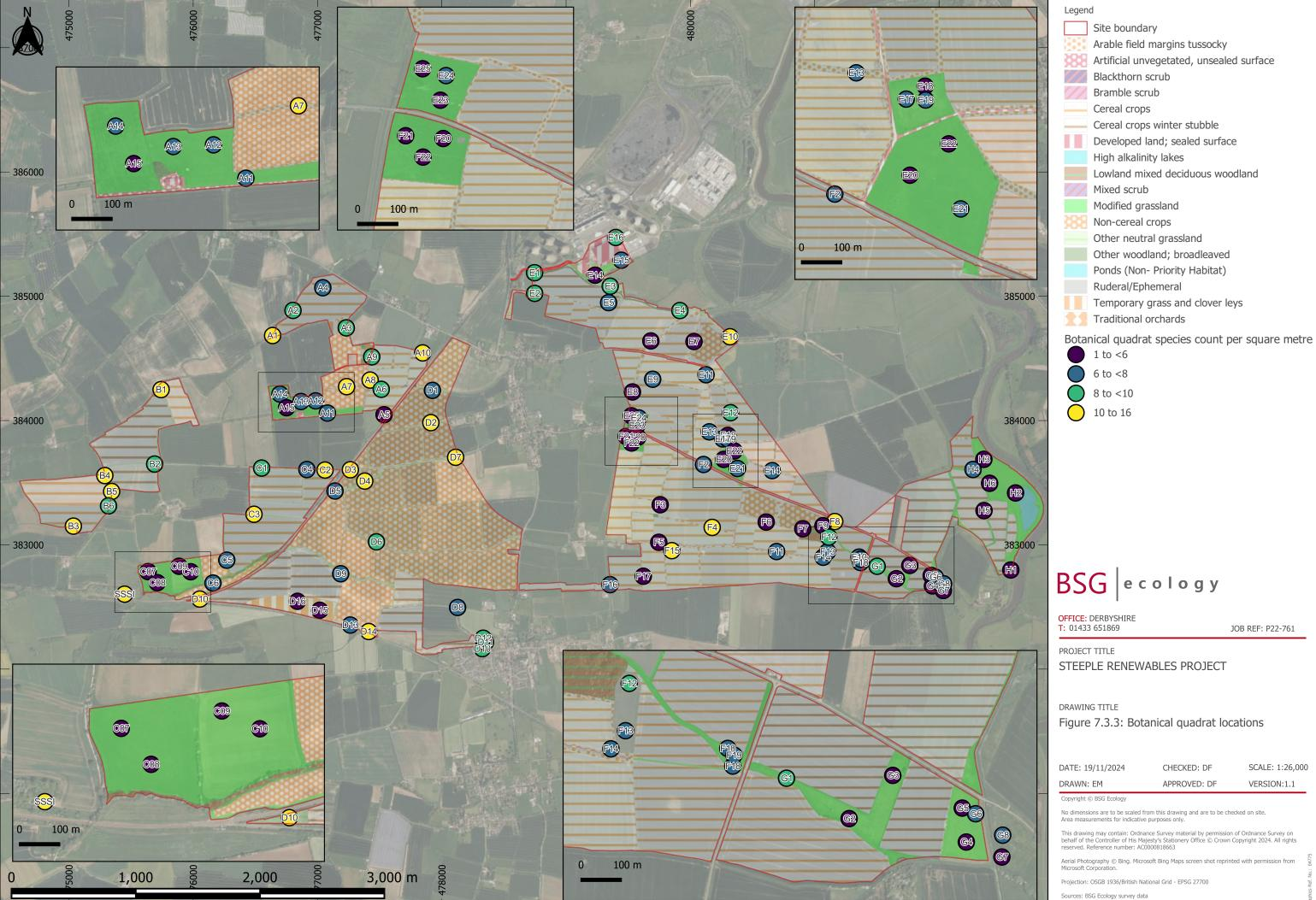
Copyright © BSG Ecology

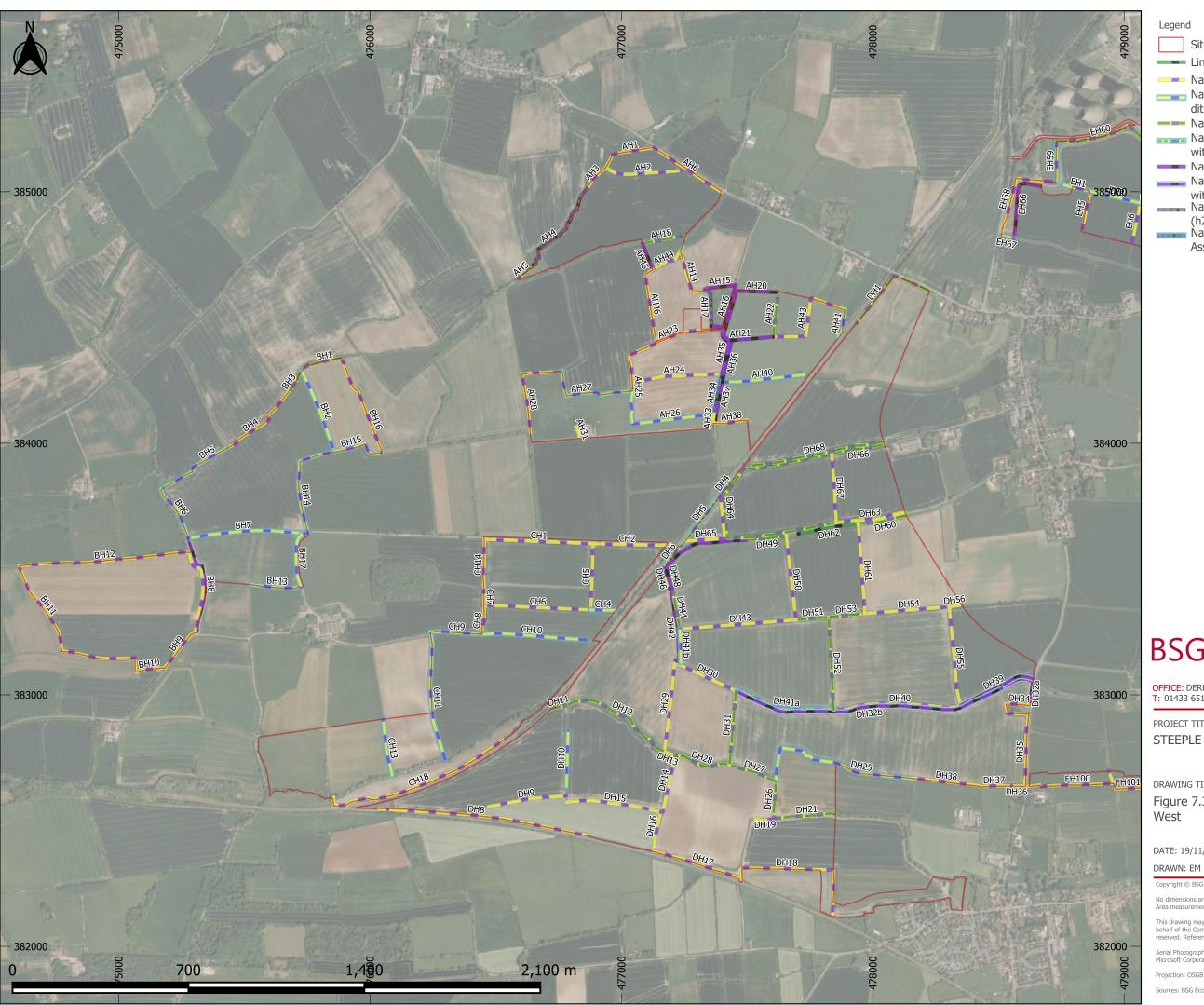
No dimensions are to be scaled from this drawing and are to be checked on site. Area measurements for indicative purposes only.

This drawing may contain: Ordnance Survey material by permission of Ordnance Survey on behalf of the Controller of His Majesty's Stationery Office © Crown Copyright 2024. All rights reserved. Reference number: AC0000818663

Aerial Photography © Bing. Microsoft Bing Maps screen shot reprinted with permission from Microsoft Corporation.

Projection: OSGB 1936/British National Grid - EPSG 27700





#### Legend

Site boundary

Line of Trees (w1g6NE2)

Native Hedgerow (h2NE5)

Native Hedgerow - Associated with bank or ditch (h2NE9)

Native Hedgerow with trees (h2NE4)

Native Hedgerow with trees - Associated with bank or ditch (h2NE8)

Native Species Rich Hedgerow (h2NE2)

Native Species Rich Hedgerow - Associated with bank or ditch (h2NE7)
Native Species Rich Hedgerow with trees

(h2NE1) Native Species Rich Hedgerow with trees -Associated with bank or ditch (h2NE6)

# BSG ecology

OFFICE: DERBYSHIRE T: 01433 651869

JOB REF: P22-761

## PROJECT TITLE

STEEPLE RENEWABLES PROJECT

## DRAWING TITLE

Figure 7.3.4a: Hedgerow and tree locations -West

DATE: 19/11/2024

CHECKED: DF

SCALE: 1:14,000

APPROVED: DF VERSION:1.1

Copyright © BSG Ecology

No dimensions are to be scaled from this drawing and are to be checked on site. Area measurements for indicative purposes only.

Projection: OSGB 1936/British National Grid - EPSG 27700

## Legend

Site boundary

**Solution** Existing Very Large Urban Tree

Existing Large Urban Tree

Existing Medium Urban Tree

Line of Trees (w1g6NE2)

Native Hedgerow (h2NE5)

Native Hedgerow - Associated with bank or ditch (h2NE9)

Native Hedgerow with trees (h2NE4)

Native Hedgerow with trees - Associated with bank or ditch (h2NE8)

Native Species Rich Hedgerow (h2NE2)

Native Species Rich Hedgerow - Associated with bank or ditch (h2NE7)

# BSG ecology

OFFICE: DERBYSHIRE T: 01433 651869

JOB REF: P22-761

## PROJECT TITLE

STEEPLE RENEWABLES PROJECT

## DRAWING TITLE

Figure 7.3.4b: Hedgerow and tree locations -East

DATE: 19/11/2024

CHECKED: DF

SCALE: 1:14,000

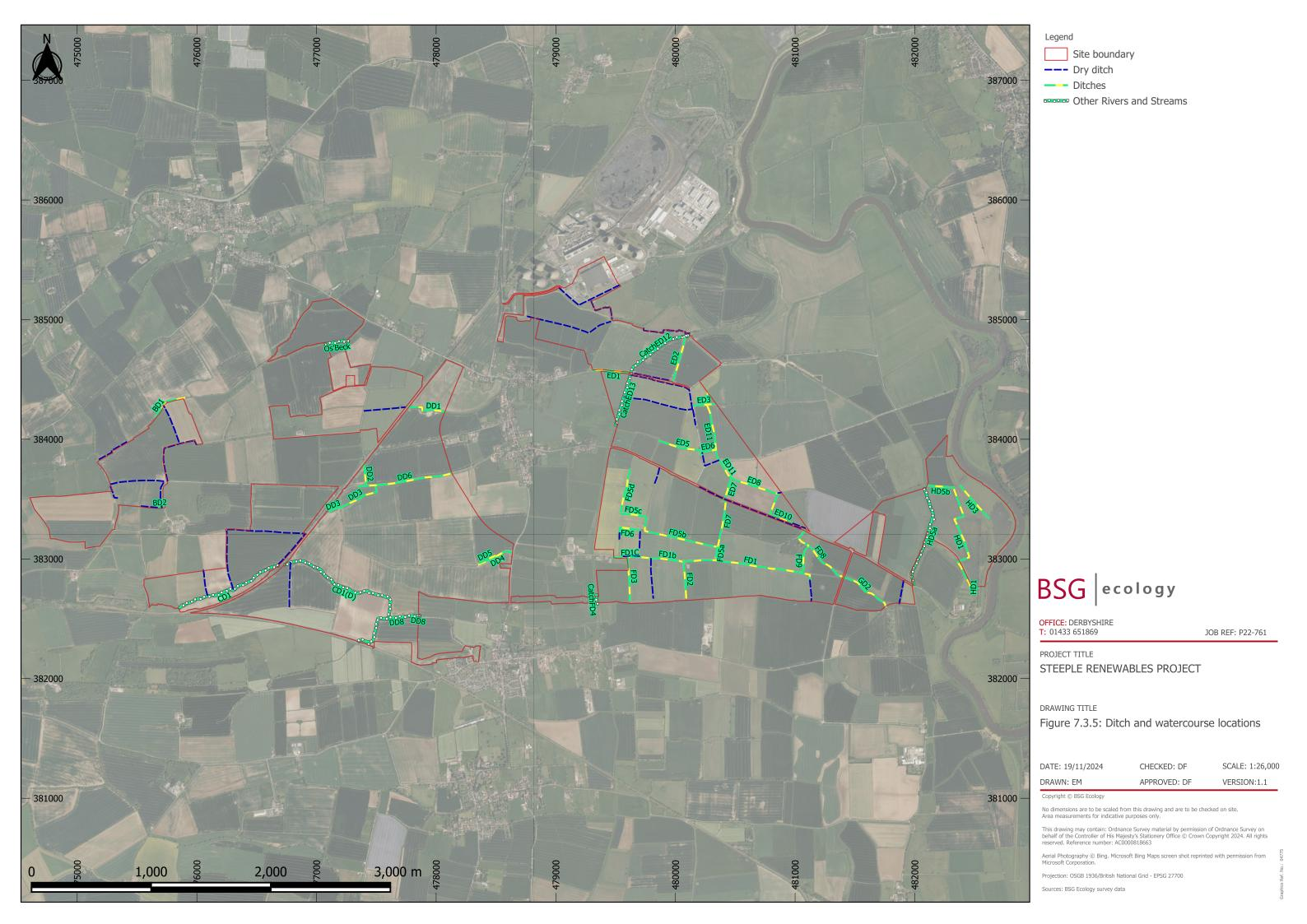
APPROVED: DF VERSION:1.1

## Copyright © BSG Ecology

This drawing may contain: Ordnance Survey material by permission of Ordnance Survey on behalf of the Controller of His Majesty's Stationery Office © Crown Copyright 2024. All rights reserved. Reference number: AC0000818663

Aerial Photography © Bing. Microsoft Bing Maps screen shot reprinted with permission from Microsoft Corporation.

Projection: OSGB 1936/British National Grid - EPSG 27700





# 6 Photographs

(overleaf)





Photograph 7.3.1: Example Arable field margin



Photograph 7.3.3: Coastal and floodplain grazing marsh in the east of the Site



Photograph 7.3.5: Example native species-rich hedgerow (reference EH66)



Photograph 7.3.7: Traditional orchard in the northwest of the Site



Photograph 7.3.2: Example grassy margin (modified grassland)



Photograph 7.3.4: Example native hedgerow (reference BH11)



Photograph 7.3.6: Example native species-rich hedgerow with trees (reference AH9)



Photograph 7.3.8: Lowland mixed deciduous woodland (Fenton Gorse) in the southeast of the Site





Photograph 7.3.9: Band of lowland mixed deciduous woodland along unnamed watercourse in the southwest of the Site



Photograph 7.3.10: Other broadleaved woodland example (plantation) in the centre of the Site



Photograph 7.3.11: Eutrophic or Mesotrophic standing water (Littleborough Lagoon) in the east of the Site



Photograph 7.3.12: Example cropland



Photograph 7.3.13: Example grassy ley in the southwest of the Site



Photograph 7.3.14: Example of modified grassland



Photograph 7.3.15: Example of other neutral grassland



Photograph 7.3.16: Example wet ditch





Photograph 7.3.17: Example of large drains, Catchwater Drain (other rivers and streams)



Photograph 7.3.18: Example of scrub habitat in the northwest of the Site



Photograph 7.3.19: Line of trees



Photograph 7.3.20: Example individual trees in the north of the Site (West Burton Power Station)



Photograph 7.3.21: Ruderal vegetation and tall forbs in the east of the Site



Photograph 7.3.22: Example of urban habitats in the north of the Site (West Burton Power Station)



# 7 Appendices

(overleaf)



# Appendix 7.3.1: Notable plant records

Notable plant records from the last 20 years

Grid reference	Common name	name		Recorded on Site during 2024 surveys		
SK8084	Common Cudweed	Filago germanica		(GB)	Sturton le Steeple	No
SK7582	Corn Mint	Mentha arvensis	18/06/2011	Near Threatened (Eng.)	Clarborough	No
SK7584	Field Scabious	Knautia arvensis	13/07/2019	Near Threatened (Eng.)	South Wheatley track verge	No
	Green-winged Orchid	Anacamptis morio	09/05/2014	Near Threatened (GB)	West Burton Meadow	No
SK787851	Green-winged Orchid	Anacamptis morio		Near Threatened (GB)	West Burton Meadow widespread & frequent, unimproved grassland - NWT reserve. Also recorded 1997, 2004	No
SK785850	Green-winged Orchid	Anacamptis morio	06/06/2019	Near Threatened (GB)	West Burton Meadow at least 10 spikes at SK7854785004 & at least 10 spikes at SK7869585084	No
SK803830	Hedge Bindweed species	Calystegia sepium subsp. roseata	11/08/2008	County Rare	Fenton Lane Drain	No
SK796830	Hybrid Water- cress	Nasturtium x sterile	09/08/2016	County Scarce	Fenton Lane Drain Locally dominant along a section of shallow roadside drain	No
SK7582	Large-leaved Lime	Tilia platyphyllos	18/06/2011	Nationally Scarce	Clarborough in roadside hedgerow - same height as shrubs on either side	No
SK8083	Large-leaved Lime	Tilia platyphyllos	09/08/2016	Nationally Scarce	Littleborough	No
SK815828	Opposite-leaved Pondweed	Groenlandia densa	28/08/2013	Vulnerable (GB)	Thornhill Lane drain, Littleborough (East)	No
SK812830	Opposite-leaved Pondweed	Groenlandia densa	28/08/2013	Vulnerable (GB)	Thornhill Lane drain, Littleborough (East)	No
SK7885	Quaking-grass	Briza media		Near Threatened (Eng.)	West Burton Meadow	No
SK826831	Round-fruited Rush	Juncus compressus	16/08/2012	Near Threatened (GB)	Littleborough Ballast Pit	Yes
SK778829	Rye Brome	Bromus secalinus		Vulnerable (GB)	Sturton le Steeple Field locally abundant in cereal crop	Yes
SK772831	Rye Brome	Bromus secalinus		Vulnerable (GB)	Sturton le Steeple Field locally abundant in cereal crop	Yes
	Rye Brome	Bromus secalinus		Vulnerable (GB)	Sturton le Steeple Field LA on edge of rape field	Yes
	Rye Brome	Bromus secalinus		Vulnerable (GB)	Sturton le Steeple Field scattered plants in rape field	Yes
SK796826	Rye Brome	Bromus secalinus	09/08/2016	Vulnerable (GB)	North Leverton Field locally abundant on arable margin	Yes
SK7582	Sanicle	Sanicula europaea		(Eng.)	Clarborough Tunnel	No
SK7582	Sanicle	Sanicula europaea		(Eng.)	Clarborough Tunnel	No
	Short-leaved Water-starwort	Callitriche truncata		,	River Trent, Littleborough	No
SK8283	Short-leaved Water-starwort	Callitriche truncata		,	Littleborough Borrow Pit	No
SK824846	Short-leaved Water-starwort	Callitriche truncata	16/08/2012	Nationally Scarce	Out Ings pools by tidal Trent, rare, also present in 1999	No
SK802836	Stingless Nettle	Urtica dioica subsp. galeopsifolia	03/07/2019	County Scarce	Littleborough Road, Sturton le Steeple Rare, roadside ditch on N. side.	No
SK827832	Tasteless Water- pepper	Persicaria mitis	04/09/2010	Vulnerable (Eng.)	River Trent, Littleborough	No
SK824845	Tasteless Water- pepper	Persicaria mitis	04/09/2010	Vulnerable (Eng.)	River Trent, Sturton le Steeple	No
SK7582	Wood-sorrel	Oxalis acetosella		(Eng.)	Clarborough	No
SK7682	Wood-sorrel	Oxalis acetosella	18/06/2011	Near Threatened (Eng.)	Clarborough	No



## Appendix 7.3.2: Botanical survey results

- 7.1 The following tables provide the botanical species lists associated with each of the quadrat samples. The tables have been provided in order of the survey date. The weather conditions on each survey date are presented ahead of the related quadrat survey results.
- 7.2 The abundance (percentage cover) of each species has been estimated by use of the following notations:
  - 91–100% = 10
  - 76–90% = 9
  - 51–75% = 8
  - 34–50% = 7
  - 26–33% = 6
  - 11–25% = 5
  - 4–10% = 4
  - 4% (many individuals) = 3
  - <4% (several individuals) = 2
  - <4% (few individuals) = 1</li>

Date: 16/05/2024

Weather: intermittent rain, overcast (8 oktas), 18 C, light breeze

Common name	Scientific name	Quadrat	Quadrat reference (refer to Figure 7.3.3 for location)						
		G1	G2	G3	G4	G5	G6	G7	G8
Broad-leaved dock	Rumex obtusifolius					1			1
Bulbous buttercup	Ranunculus bulbosus								2
Cock's-foot	Dactylis glomerata	4	5						
Common nettle	Urtica dioica							8	
Common vetch	Vicia sativa subsp. segetalis		1						
Cow parsley	Anthriscus sylvestris							1	
Creeping bent	Agrostis stolonifera	8							
Creeping buttercup	Ranunculus repens				7		5		
Creeping thistle	Cirsium arvense		2						
Dandelion	Taraxacum agg.		2				6		4
False oat-grass	Arrhenatherum elatius		9						
Hogweed	Heracleum sphondylium	1						1	
Horsetail species	Equisetum sp.	1							
Loose silky bent	Apera spica-venti					10	6		
Meadow foxtail	Alopecurus pratensis						5	7	9
Nipplewort	Lapsana communis			1					
Perennial rye-grass	Lolium perenne	6							
Rough meadow-grass	Poa trivialis			7					
Smooth meadow-grass	Poa pratensis	4			7	5	4		4
Soft-brome	Bromus hordeaceus	1							3
Yorkshire-fog	Holcus lanatus	6		5	6		6		
Total species per m <sup>2</sup>		8	5	3	3	3	6	4	6
% Moss Cover		0	0	0	0	0	0	0	0
% Bare Ground		0	0	40	0	0	0	0	0
Average Sward Height (cm)		20	40	10	20	30	30	80	60



Common name	Scientific name	Quadrat	reference	(refer to	Figure 7.3	.3 for loca	ition)		
		F18	F19	E17	E18	E19	E20	E21	E22
Black bent	Agrostis gigantea				2				
Broad-leaved dock	Rumex obtusifolius				4				
Cock's-foot	Dactylis glomerata	5	1				4	5	
Common nettle	Urtica dioica					1			
Creeping buttercup	Ranunculus repens	7	6						
Creeping thistle (dead	Cirsium arvense			4	5	3			
stems)									
Dandelion	Taraxacum agg.			1					
False oat-grass (dead	Arrhenatherum elatius			7					
stems)									
Greater plantain	Plantago major	2							
Marsh foxtail	Alopecurus geniculatus						2	8	8
Nipplewort	Lapsana communis			1					
Oxeye daisy	Leucanthemum vulgare			7		2			
Perennial rye-grass	Lolium perenne	5	4	4			5	5	4
Rough meadow-grass	Poa trivialis	4	4				8	5	7
Smooth meadow-grass	Poa pratensis	4	3			4		4	4
Soft-brome	Bromus hordeaceus						7		
Tall fescue	Schedonorus							4	
	arundinaceus								
White clover	Trifolium repens	7							
Willowherb sp.	Chamerion sp.					1			
Yorkshire-fog	Holcus lanatus		8			2			2
Total species per m <sup>2</sup>		7	6	6	3	6	5	6	5
% Moss Cover		0	0	40	0	60	0	0	0
% Bare Ground		3	10	0	80	20	0	0	0
Average Sward Height		20	20	40	80	30	80	80	60
(cm)									1

Common name	Scientific name	Quadra	tific name Quadrat reference (refer to Figure 7.3.3 for location)							
		E23	E24	E25	F20	F21	F22	A11	A12	A13
Cock's-foot	Dactylis glomerata	4	4	7	7	7	7	3		
False oat-grass	Arrhenatherum elatius							5		
Marsh foxtail	Alopecurus geniculatus				5	2	2			
Meadow foxtail	Alopecurus pratensis	6	4	4					6	7
Perennial rye-grass	Lolium perenne	4	6	6	4			7	7	5
Rough meadow-grass	Poa trivialis	5	7	6	7	8	7		4	7
Smooth meadow-grass	Poa pratensis							4	5	4
Soft-brome	Bromus hordeaceus	2	4			1	4			
Yorkshire-fog	Holcus lanatus		2	4				7	5	8
Red fescue	Festuca rubra							4	4	4
Total species per m <sup>2</sup>		5	6	5	4	4	4	6	6	6
% Moss Cover		0	0	0	0	0	0	0	0	0
% Bare Ground		0	0	0	0	0	0	0	0	0
Average Sward Height (cm)		40	30	40	80	60	80	30	40	40



Date: 21/05/2024

Weather: dry, overcast (8 oktas), 17 C, light breeze

Common name	Scientific name	Quadrat	reference	(refer to F	igure 7.3.3	for location	on)	
		A14	A15	D10	D11	D12	D13	D14
Annual meadow-grass	Poa annua						3	
Ash (seedlings)	Fraxinus excelsior					2		
Broad-leaved dock	Rumex obtusifolius							2
Cock's-foot	Dactylis glomerata	4						
Common field-speedwell	Veronica persica						1	
Common ragwort	Senecio jacobaea				1			2
Common vetch	Vicia sativa subsp. segetalis					1		
Cow parsley	Anthriscus sylvestris	1						
Creeping buttercup	Ranunculus repens					5		5
Cuckooflower (leaf)	Cardamine pratensis				1			
Cut-leaved crane's-bill	Geranium dissectum			1	1		1	
Dandelion	Taraxacum agg.			1	1	1		
Dove's-foot crane's-bill	Geranium molle			1				
False oat-grass	Arrhenatherum elatius							1
Feverfew	Tanacetum parthenium							2
Hairy st johns wort	Hypericum hirsutum							1
Hedge bindweed	Calystegia sepium			1				
Herb-robert	Geranium robertianum							1
Mayweed species (only leaves)	Matricaria sp.						1	
Meadow foxtail	Alopecurus pratensis	7						
Perennial rye-grass	Lolium perenne		4		8			
Primrose	Primula vulgaris							1
Red fescue	Festuca rubra			4				
Rough meadow-grass	Poa trivialis	6	6	4	5	6	3	5
Soft-brome	Bromus hordeaceus	6	4		5	3		
Square-stalked willowherb	Epilobium tetragonum				1	6	7	
Willowherb sp.	Chamerion sp.			2				2
Wood avens	Geum urbanum					1		
Yorkshire-fog	Holcus lanatus	8	9	3	5	7		
Total species per m <sup>2</sup>		6	4	8	9	9	6	10
% Moss Cover		0	0	0	0	0	10	30
% Bare Ground		0	0	40	10	10	60	10
Average Sward Height (cm)		40	40	20	30	30	10	20

Common name	Scientific name	Quadrat reference (refer to Figure 7.3.3 for location)									
		D15	D16	C7	C8	C9	C10				
Perennial rye- grass	Lolium perenne	10	10								
Rough meadow- grass	Poa trivialis			10	10	10	10				
White clover	Trifolium repens			1	1	1	1				
Total species per m <sup>2</sup>		1	1	2	2	2	2				
% Moss Cover		0	0	0	0	0					
% Bare Ground		0.3	0.3	0	0	0	0				
Average Sward Height (cm)		15	15	50	50	50	50				



Survey date: 16/07/2024

Weather: showers to start, overcast (8 oktas), still,13 C

Common name	Scientific name	Quadra	Quadrat reference (refer to Figure 7.3.3 for location)									
		F2	F3	F4	F5	F6	F7	F8	F9			
Bitter vetch	Vicia ervilia		1									
Black medick	Medicago lupulina							1				
Blackthorn	Prunus spinosa				2							
Cat's ear	Hypochaeris radicata			3				3				
Cleavers	Galium aparine	2				2						
Cock's-foot	Dactylis glomerata	4	3	3				4	2			
Common bent	Agrostis capillaris			3				6				
Common nettle	Urtica dioica				3							
Common ragwort	Senecio jacobaea							1				
Cow parsley	Anthriscus sylvestris				2							
Creeping bent	Agrostis stolonifera	5							5			
Creeping buttercup	Ranunculus repens			3			8		8			
Creeping thistle	Cirsium arvense					4	2					
Elder	Sambucus nigra							1				
False oat-grass	Arrhenatherum elatius	6			8	9						
Great willowherb	Epilobium hirsutum					1						
Hedge bindweed	Calystegia sepium	3										
Hogweed	Heracleum sphondylium	3		1								
Perennial rye-grass	Lolium perenne	5		2				4	3			
Red bartsia	Odontites vernus			2								
Ribwort plantain	Plantago lanceolata			5				2				
Rye brome	Bromus secalinus								2			
Sheep's-fescue	Festuca ovina		3									
Smooth tare	Vicia tetrasperma			6			2	6				
Soft-rush	Juncus effusus								1			
Taraxacum sp.	Taraxacum sp.			2								
White clover	Trifolium repens			3			2					
Wood dock	Rumex sanguineus				5							
Yorkshire-fog	Holcus lanatus		9	8			6	6				
Total species per m <sup>2</sup>		7	4	12	5	4	5	10	5			
% Bare Ground		0	30	30	0	0	0	50	10			
% Moss Cover		0	0	0	10	0	5	10	5			
Average Sward Height (cm)		130	70	80	100	130	5	50	15			



Common name	Scientific name	Quadrat reference (refer to Figure 7.3.3 for location)							
		F10	F11	F12	F13	F14	F15	F16	F17
Bitter vetch	Vicia ervilia	1							
Bramble	Rubus fruticosus agg.		2				2		
Bristly oxtongue	Helminthotheca echioides			1	2				
Broad-leaved dock	Rumex obtusifolius			1	4				
Cleavers	Galium aparine								3
Cock's-foot	Dactylis glomerata		3					4	1
Common couch	Elytrigia repens						2		
Common nettle	Urtica dioica								1
Common ragwort	Senecio jacobaea	1		1	2				
Cow parsley	Anthriscus sylvestris						1		
Creeping bent	Agrostis stolonifera			1	4	3			
Creeping thistle	Cirsium arvense	2		8	8		5		
Crested dog's tail	Cynosurus cristatus	2							
False oat-grass	Arrhenatherum elatius		5			5	7	4	9
Great willowherb	Epilobium hirsutum			1					
Hogweed	Heracleum sphondylium		1			1	3		1
Marsh willowherb	Epilobium palustre			5	4				
Meadow buttercup	Ranunculus acris		1						
Meadowsweet	Filipendula ulmaria		4						
Oxeye daisy	Leucanthemum vulgare						3		
Pedunculate oak	Quercus robur			1					
Perennial rye-grass	Lolium perenne	4						3	
Red fescue	Festuca rubra						3		
Ribwort plantain	Plantago lanceolata			1					
Rye brome	Bromus secalinus	2							
Smooth tare	Vicia tetrasperma			1		5	3		
Spear thistle	Cirsium vulgare						1		
Taraxacum sp.	Taraxacum sp.							1	
White clover	Trifolium repens					3			
Wild teasel	Dipsacus fullonum		1						
Wood dock	Rumex sanguineus						2	1	
Yorkshire-fog	Holcus lanatus	9				8		8	
Total species per m <sup>2</sup>		7	7	10	6	6	11	6	5
% Bare Ground		2	0	0	0	0	0	0	0
% Moss Cover		20	0	60	60	0	0	0	0
Average Sward Height (cm)		80	110	100	120	80	100	120	100



Date: 17/07/2024

Weather: dry, sunny spells (4 otkas), light breeze, 22

Common name	Scientific name	Quadrat	reference (	refer to Fi	gure 7.3.3 f	for location	1)
		H1	H2	Н3	H4	H5	H6
Amphibious bistort	Persicaria amphibia				3		
Annual meadow-grass	Poa annua			4			
Bristly oxtongue	Helminthotheca echioides				5		
Cock's-foot	Dactylis glomerata					3	
Common nettle	Urtica dioica			2	3		
Creeping bent	Agrostis stolonifera	9	9	9			5
Creeping thistle	Cirsium arvense		1				
False oat-grass	Arrhenatherum elatius				5		
False oat-grass	Arrhenatherum elatius					8	
Garlic mustard	Alliaria petiolata					3	
Hogweed	Heracleum sphondylium					2	
Perennial rye-grass	Lolium perenne						2
Phalaris sp.	Phalaris sp.				5		
Timothy	Phleum pratense			2			2
Tufted hair-grass	Deschampsia cespitosa subsp. cespitosa	4	4	1			8
Wood dock	Rumex sanguineus				4		
Yorkshire-fog	Holcus lanatus						2
Total species per m <sup>2</sup>		2	3	5	6	4	5
% Moss Cover		0	0	0	0	15	0
% Bare Ground		0	0	0	0	0	0
Average Sward Height (cm)		5	4	4	130	80	100

Common name	Scientific name	Quadrat refer	ence (refer to Fig	gure 7.3.3 for loc	ation)
		C1	C2	C3	C4
Black medick	Medicago lupulina			5	
Cock's-foot	Dactylis glomerata	3	3		3
Common knapweed	Centaurea nigra	2			
Common ragwort	Senecio jacobaea	1			
Common vetch	Vicia sativa subsp.		2		
	segetalis				
Creeping bent	Agrostis stolonifera	3			
Creeping buttercup	Ranunculus repens		2	6	
Creeping cinquefoil	Potentilla reptans	4	4		2
Crested dog's tail	Cynosurus cristatus			6	
False oat-grass	Arrhenatherum elatius	6	4	4	6
Field bindweed	Convolvulus arvensis		2		3
Fragrant agrimony	Agrimonia procera		1		
Greater plantain	Plantago major			2	
Hogweed	Heracleum sphondylium	2	2	1	
Meadow buttercup	Ranunculus acris		1		
Meadow vetchling	Lathyrus pratensis		3		
Perennial rye-grass	Lolium perenne			4	
Red clover	Trifolium pratense		4		6
Red fescue	Festuca rubra	4	4		6
Ribwort plantain	Plantago lanceolata			5	
Sheep's-fescue	Festuca ovina			4	
Taraxacum sp.	Taraxacum sp.		2		
Tor grass	Brachypodium pinnatum	5			
White clover	Trifolium repens		3		
Wood dock	Rumex sanguineus		1	1	
Yorkshire-fog	Holcus lanatus		4	2	
Total species per m2		9	16	11	6
% Moss Cover		10	0	0	0
% Bare Ground		0	0	0	5
Average Sward Height (cm)		110	120	130	70



Common name	Scientific name Quadrat reference (refer to Figure 7.3.3 for location)													
		D1	D2	D3	D4	D5	D6	D7	E8	E9	E11	E12	E13	E14
Barley	Hordeum vulgare						1							
Black medick	Medicago lupulina							1						
Blackthorn	Prunus spinosa										3			
Bramble	Rubus fruticosus		2				3				4			
	agg.													
Broad-leaved dock	Rumex obtusifolius							4			_	_		2
Cock's-foot	Dactylis glomerata	3	4	4	2	4	2	4	7		5	4	_	
Common couch	Elytrigia repens												2	
Common field- speedwell	Veronica persica													
Common field-	Veronica persica		2											
speedwell	Vereinea pereiea		_											
Common	Centaurea nigra			2			6							
knapweed														
Common ragwort	Senecio jacobaea											1		
Common vetch	Vicia sativa subsp.											2		
	segetalis													
Creeping bent	Agrostis stolonifera	4	_	2	5		5			4	5		4	4
Creeping	Ranunculus repens	1	2		6			1					7	3
buttercup	Dotont'lla var tava								5					
Creeping cinquefoil	Potentilla reptans								5					
Cut-leaved	Geranium					1		4		3				
crane's-bill	dissectum													
Dove's-foot	Geranium molle						3							
crane's-bill Dove's-foot	Geranium molle									3				
crane's-bill	Geranium mone									3				
False oat-grass	Arrhenatherum	2	2	4	2		6		6	4	5	3		4
	elatius													
Field bindweed	Convolvulus		2	4								3		
	arvensis													
Greater plantain	Plantago major		2					2				_		
Hogweed	Heracleum			1		1	1		1		4	2		
Manala fantall	sphondylium													
Marsh foxtail	Alopecurus geniculatus													
Marsh foxtail	Alopecurus geniculatus											2		
Marsh willowherb	Epilobium palustre									2				
Meadow vetchling	Lathyrus pratensis			4										7
Mouse-ear species	Cerastium sp.					2								
Nipplewort	Lapsana communis										1			
Pale sedge	Carex pallescens			5										
Perennial rye-	Lolium perenne	3	4		4			5			1		4	]
grass	O de atite e													
Red bartsia	Odontites vernus		4	4										
Red clover Ribwort plantain	Trifolium pratense		2		4			2						
Rough bluegrass	Plantago lanceolata Poa trivalis		2		4			3						
Sheep's-fescue	Festuca ovina				4	4		3		4				
Smooth meadow-	Poa pratensis				7	7		2		7				
grass								_						
Smooth tare	Vicia tetrasperma			4			2					2	2	
Taraxacum sp.	Taraxacum sp.				2			2						
Timothy	Phleum pratense		7	4	2			5						
Tufted hair-grass	Deschampsia cespitosa subsp. cespitosa													4
Upright hedge- parsley	Torilis japonica		2	1										
White clover	Trifolium repens		4		4	5								
Wood dock	Rumex sanguineus	1											1	
Yorkshire-fog	Holcus lanatus	7				9						6	7	4
Total species per m <sup>2</sup>		7	13	12	11	7	9	11	4	6	7	9	7	7
% Moss Cover		0	0	0	0	5	0	5	0	5	10	0	0	0
% Bare Ground		0	5	0	0	0	0	0	0	40	5	0	0	0
Average Sward		110	100	20	100	120	120	70	120	10	15	50	20	80
Height (cm)														



Date:19/07/2024

Weather: dry, clear sky (0 oktas), still, 22 C

\*SSSI indicates the offsite Clarborough Tunnel SSSI

	fsite Clarborough Tunn			oo (rofe-	to Eleven	0 7 2 2 f-	r locatio	۵۱		
Common name	Scientific name						r location		-00	0001*
Plack hant	Agraetia gigantas	B1	B2	<b>B3</b>	B4	<b>B5</b>	<b>B6</b>	C5	C6	SSSI*
Black bent Black medick	Agrostis gigantea	2		1			3			4
	Medicago lupulina Prunus spinosa				4	4	7			4
Blackthorn Bramble					4	2	1		2	
	Rubus fruticosus agg.		2						2	1
Cat's ear Cock's-foot	Hypochaeris radicata  Dactylis glomerata		2		2		2		5	2
Common bird's-foot-	Lotus corniculatus								3	
trefoil	Lotus comiculatus									2
Common couch	Elytrigia repens				2					
Common Ivy	Hedera helix			2					1	
Common knapweed	Centaurea nigra				6	2	2			
Creeping bent	Agrostis stolonifera		3	4				5		
Creeping buttercup	Ranunculus repens	3	3		4	2		3		
Creeping thistle	Cirsium arvense								2	
Crested dog's tail	Cynosurus cristatus	6	3	8						5
Curled Dock	Rumex crispus		-					1		
Daisy	Bellis perennis									2
English elm	Ulmus procera			1						
False oat-grass	Arrhenatherum elatius		5	6	5	5	7	5	5	
Field bindweed	Convolvulus arvensis			-	3	_	-			
Glaucus sedge	Carex flacca									2
(unconfirmed grazed	Carox nassa									_
sample)										
Goat's-beard	Tragopogon pratensis			2						
Greater bird's-foot-	Lotus pedunculatus				1					
trefoil					-					
Greater plantain	Plantago major	1								
Hawthorn	Crataegus monogyna									1
Hedge bindweed	Calystegia sepium		2							
Hogweed	Heracleum sphondylium			1			1			
Meadow buttercup	Ranunculus acris				2					
Meadow vetchling	Lathyrus pratensis					5	2			
Meadowsweet	Filipendula ulmaria				3	5				
Perennial rye-grass	Lolium perenne	4	3							
Perforate St John's-	Hypericum perforatum	1								
wort	,									
Quaking-grass	Briza media									2
Red clover	Trifolium pratense				4	2				
Ribwort plantain	Plantago lanceolata				3	2				
Selfheal	Prunella vulgaris	4								
Sheep's-fescue	Festuca ovina			5	6	3	4			2
Smooth tare	Vicia tetrasperma			_	3	2		_		
Spiny restharrow	Ononis spinosa					2				
Taraxacum sp.	Taraxacum sp.		3	4						
Timothy	Phleum pratense	2			1			5		
White clover	Trifolium repens	6		_	3			3		2
Wood dock	Rumex sanguineus			1					1	
Yorkshire-fog	Holcus lanatus	2	5	_	2	3		_	5	5
Total species per m <sup>2</sup>		10	9	11	17	14	8	6	7	12
% Moss Cover		0	0	30	20	0	0	0	0	10
% Bare Ground		0	0	0	0	0	0	0	0	5
Average Sward Height		30	50	60	150	100	130	70	110	4
(cm)						. 50	.50	. •	. 10	
(9111)										



Common name	Scientific name	Quadrat	reference	(refer to Fi	igure 7.3.3	for location	on)		
		E1	E2	E3	E4	E5	E6	E7	E10
Black bent	Agrostis gigantea					2			
Black medick	Medicago lupulina		3	3					
Cat's ear	Hypochaeris radicata								4
Cock's-foot	Dactylis glomerata					5	6	4	
Common centaury	Centaurium erythraea								2
Common knapweed	Centaurea nigra	4		5					
Common ragwort	Senecio jacobaea			2					3
Common vetch	Vicia sativa subsp. segetalis								2
Creeping bent	Agrostis stolonifera		5		4				3
Creeping buttercup	Ranunculus repens	5	5			3	4		
Creeping thistle	Cirsium arvense				3			3	
Crested dog's tail	Cynosurus cristatus	5		5					
Curled dock	Rumex crispus		1						1
Dove's-foot crane's-bill	Geranium molle				3				
False oat-grass	Arrhenatherum elatius	2					3	6	3
Hogweed	Heracleum sphondylium				3			3	
Meadow buttercup	Ranunculus acris								
Oxeye daisy	Leucanthemum vulgare			4					
Perennial rye-grass	Lolium perenne					5			
Red bartsia	Odontites vernus	2	3						5
Red fescue	Festuca rubra	3	3	4	2				
Ribwort plantain	Plantago lanceolata	4		6	4				
Rosebay willowherb	Chamerion angustifolium								2
Selfheal	Prunella vulgaris	4							
Smooth tare	Vicia tetrasperma	4	6			4			
Taraxacum sp.	Taraxacum sp.						1	2	3
Timothy	Phleum pratense				2	2			
White clover	Trifolium repens		4	5					
Wood dock	Rumex sanguineus								
Yorkshire-fog	Holcus lanatus		4	4	8	5	3		
Total species per m2		9	9	9	8	7	5	5	10
% Moss Cover		20	0	20	0	0	0	0	10
% Bare Ground		5	0	0	10	0	0	0	20
Average Sward Height (cm)		10	50	100	100	30	100	100	50

Date: 23/07/2024

Weather: dry, sunny (3 otkas), light breeze

Common name	Scientific name		reference ( 3.3 for loca	
		E14	E15	E16
Annual meadow-grass	Poa annua		3	
Black medick	Medicago lupulina		4	3
Bristly oxtongue	Helminthotheca echioides			1
Creeping bent	Agrostis stolonifera	4	5	4
Daisy	Bellis perennis		3	
Greater plantain	Plantago major			4
Mouse-ear species	Cerastium sp.	2	4	
Perennial rye-grass	Lolium perenne			5
Red clover	Trifolium pratense			3
Red fescue	Festuca rubra		5	
Ribwort plantain	Plantago lanceolata			3
Sheep's-fescue	Festuca ovina			5
Springy turf-moss	Rhytidiadelphus squarrosus		3	
Taraxacum sp.	Taraxacum sp.	2		
Timothy	Phleum pratense			5
White clover	Trifolium repens	4		
Yorkshire-fog	Holcus lanatus	6		
Total species per m <sup>2</sup>		5	7	9
% Moss Cover		0	10	0
% Bare Ground		0	0	30
Average Sward Height (cm)		7	7	20



Common name	Scientific name	Quadrat reference (refer to Figure 7.3.3 for location)									
		A1	A2	A3	A4	A5	A6	<b>A</b> 7	, A8	A9	A10
Ash	Fraxinus excelsior	1									
Black bent	Agrostis gigantea		3							4	
Black medick	Medicago lupulina	3							1		4
Blackthorn	Prunus spinosa				2		2		1		1
Bramble	Rubus fruticosus agg.	2					4		1	3	
Bristly oxtongue	Helminthotheca echioides	2									
Cock's-foot	Dactylis glomerata		3							5	
Common Ivy	Hedera helix									1	
Common knapweed	Centaurea nigra							6			
Common ragwort	Senecio jacobaea	2		3							1
Creeping bent	Agrostis stolonifera	4	4								4
Creeping buttercup	Ranunculus repens			4							
Creeping thistle	Cirsium arvense			3		2					
Crested dog's tail	Cynosurus cristatus				6		4		6		
Dove's-foot crane's-bill	Geranium molle										4
False oat-grass	Arrhenatherum elatius	2	6	4	4	8	6	6			6
Field bindweed	Convolvulus arvensis							3			
Goat's-beard	Tragopogon pratensis										2
Greater plantain	Plantago major							4			
Hawthorn	Crataegus monogyna									1	
Hogweed	Heracleum sphondylium					2		2			
Horsetail species	Equisetum sp.			5							
Meadow foxtail	Alopecurus pratensis		6	2			1				
Meadow vetchling	Lathyrus pratensis							3			
Pedunculate oak	Quercus robur			2							
Perennial rye-grass	Lolium perenne				3				5		4
Red clover	Trifolium pratense								5		1
Red fescue	Festuca rubra		3					3			
Ribwort plantain	Plantago lanceolata							2			
Sheep's-fescue	Festuca ovina						4				4
Smooth tare	Vicia tetrasperma	3				2	2				2
Soft-brome	Bromus hordeaceus	4									4
Taraxacum sp.	Taraxacum sp.				3			3	2	1	2
Timothy	Phleum pratense		1	3		1			5	3	
White clover	Trifolium repens							4	2		
Wood dock	Rumex sanguineus									4	
Yorkshire-fog	Holcus lanatus	6	4	6	6		5	2	4		4
Total species per m <sup>2</sup>		10	8	9	6	5	8	11	10	8	14
% Moss Cover		5	0	0	0	0	0	0	5	0	0
% Bare Ground		5	0	7	0	0	5	5	0	0	0
Average Sward Height (cm)		90	70	100	30	140	10	60	90	110	6



Date: 25/07/2024

Weather: overcast (8 otkas), intermittent light rain, light breeze, 20 C

Common name	Scientific name		eference (re 3.3 for locat	
		D8	D9	D10
Bramble	Rubus fruticosus agg.		4	
Common Ivy	Hedera helix		3	
Common nettle	Urtica dioica		2	
Common ragwort	Senecio jacobaea	4		
Creeping bent	Agrostis stolonifera	7		
Cut-leaved crane's-bill	Geranium dissectum			1
Dandelion	Taraxacum agg.			1
Dove's-foot crane's-bill	Geranium molle			1
False oat-grass	Arrhenatherum elatius		9	
Field bindweed	Convolvulus arvensis	2		
Great willowherb	Epilobium hirsutum	1		
Hedge bindweed	Calystegia sepium			1
Hogweed	Heracleum sphondylium		3	
Nipplewort	Lapsana communis		3	
Perennial rye-grass	Lolium perenne	4		
Red fescue	Festuca rubra			4
Rough meadow-grass	Poa trivialis			4
Smooth tare	Vicia tetrasperma	1		
Spear thistle	Cirsium vulgare	4		
Willowherb sp.	Chamerion sp.			2
Yorkshire-fog	Holcus lanatus			3
Total species per m <sup>2</sup>		7	6	8
% Moss Cover	-	0	0	0
% Bare Ground		10	0	40
Average Sward Height		40	90	20
(cm)				



## Appendix 7.3.3: Preliminary hedgerow condition assessment results

- 7.3 The table below provides a summary of the preliminary hedgerow condition assessments completed to date (i.e. the ground-truthing surveys). This shows the results of surveys of 51 hedgerows that had potential to be species-rich. Further data regarding hedgerow condition (inferred from other data sources) and The Hedgerow Regulations assessment findings will be provided at a later stage.
  - A1: Height > 1.5 m average along length
  - A2: Width > 1.5 m average along length
  - B1: Gap between ground and base of canopy <0.5 m for >90% of length
  - B2: Gaps make up <10% of total length; and no canopy gaps >5 m
  - C1: Undisturbed ground and perennial vegetation
  - C2: Nutrient-enriched perennial vegetation
  - D1: >90% of the hedgerow and undisturbed ground is free of invasive non-native plant species
  - D2: >90% of the hedgerow or undisturbed ground is free of damage caused by human activities
  - E1: There is more than one age-class (or morphology) of tree present (for example: young, mature, veteran and or ancient), and there is on average at least one mature, ancient or veteran tree present per 20 50 m of hedgerow
  - E2: At least 95% of hedgerow trees are in a healthy condition (excluding veteran features valuable for wildlife). There is little or no evidence of an adverse impact on tree health by damage from livestock or wild animals, pests or diseases, or human activity

Ref.	Habitat	Condition	<b>A</b> 1	A2	B1	B2	C1	C2	D1	D2	E1	E2	Comments
AH1	Native Hedgerow	Good	Yes	Yes	Yes	Yes	Yes	Yes	Yes	Yes			
AH15	Native Species Rich Hedgerow	Good	Yes	Yes	No	Yes	Yes	Yes	Yes	Yes			West corner is scrub.
AH16	Native Species Rich Hedgerow	Good	Yes	Yes	Yes	Yes	Yes	Yes	Yes	Yes	No	Yes	
AH17	Native Species Rich Hedgerow with trees	Good	Yes	Yes	No	Yes	Yes	Yes	Yes	Yes	No	Yes	
AH18	Native Hedgerow with trees	Good	Yes	Yes	Yes	No	Yes	Yes	Yes	Yes	Yes	Yes	One gap of 5 m and ca. five gaps of 1 m.
AH20	Native Species Rich Hedgerow	Good	Yes	Yes	Yes	No	Yes	Yes	Yes	Yes			7 m gap in west.
AH21	Native Species Rich Hedgerow	Good	Yes	Yes	Yes	Yes	Yes	Yes	Yes	Yes			Wide in places, nearing 5 m.
AH22	Native Hedgerow with trees	Moderate	Yes	Yes	Yes	No	Yes	Yes	Yes	Yes	No	No	Multiple 1-4 m gaps.
AH23	Native Hedgerow	Good	Yes	Yes	Yes	No	Yes	Yes	Yes	Yes			Multiple 1-2 m gaps.
AH24	Native Hedgerow	Good	Yes	Yes	Yes	Yes	Yes	Yes	Yes	Yes			
AH26	Native Hedgerow - Associated with bank or ditch	Good	Yes	Yes	No	Yes	Yes	Yes	Yes	Yes			
AH27	Native Hedgerow - Associated with bank or ditch	Good	Yes	Yes	No	Yes	Yes	Yes	Yes	Yes			4 m gap /gate, 1 m gap, ditch present along over half.
AH28	Native Hedgerow	Moderate	Yes	Yes	No	No	Yes	Yes	Yes	Yes			10 m gap, three 1 m gaps, 4 m gap.
АН3	Native Hedgerow	Good	Yes	Yes	Yes	Yes	Yes	Yes	Yes	Yes			
AH31	Native Hedgerow	Good	Yes	Yes	Yes	Yes	Yes	No	Yes	Yes			



Ref.	Habitat	Condition	A1	A2	B1	B2	C1	C2	D1	D2	E1	E2	Comments
AH34	Native Hedgerow with trees - Associated with bank or ditch	Good	Yes	Yes		Yes	Yes	Yes	Yes	Yes	No	Yes	
AH35	Native Species Rich Hedgerow - Associated with bank or ditch	Good	Yes										
AH36	Native Species Rich Hedgerow	Good	Yes			Ditch present along about 1/3 of length.							
AH37	Native Species Rich Hedgerow	Good	Yes										
AH4	Native Species Rich Hedgerow with trees	Good	Yes	Yes	Yes	No	Yes	Yes	Yes	Yes	Yes	Yes	Approximately four gaps that are 5 m wide.
AH40	Native Hedgerow with trees - Associated with bank or ditch	Moderate	Yes	Yes	Yes	No	Yes	Yes	Yes	No			12 m gap in west, flailing damage along centre south side.
AH43	Native Hedgerow	Good	Yes	Yes	Yes	No	No	Yes	Yes	Yes			Three 9 m gaps, 5 m track damage, southwest section is separated by >20 m (still recorded on AH40d and e to be split).
AH45	Native Species Rich Hedgerow	Good	Yes			Not connected to either south or northern hedgerow. 10 m gap north. 12 m gap south.							
AH46	Native Hedgerow	Good	Yes	Yes	No	Yes	Yes	Yes	Yes	Yes			Gap in corner. Short northern section will be connected to the hedgerows going east. Multiple 1 m gaps.
AH5	Native Hedgerow with trees	Good	Yes	No	Yes								
BH11	Native Hedgerow	Good	Yes	No	Yes	Yes	Yes	No	Yes	Yes			
BH12	Native Hedgerow	Good	Yes			Partly forms part of the LWS.							
Bh16	Native Hedgerow	Moderate	Yes	Yes	Yes	No	Yes	No	Yes	No			
ВН4	Native Hedgerow	Good	Yes	Yes	Yes	Yes	Yes	No	Yes	Yes			
Bh8	Native Species Rich Hedgerow - Associated with bank or ditch	Good	Yes	Yes	Yes	Yes	Yes	No	Yes	No			
ВН9	Native Hedgerow	Good	Yes	Yes	Yes	Yes	Yes	No	Yes	Yes			
Ch4	Native Hedgerow - Associated with bank or ditch	Good	Yes	Yes	Yes	Yes	Yes	No	Yes	Yes			
Ch5	Native Hedgerow	Good	Yes	Yes	Yes	Yes	Yes	No	Yes	Yes			
DH29	Native Hedgerow	Good	Yes	Yes	No	Yes	No	Yes	Yes	Yes			1 m gap.
DH32a	Native Species Rich Hedgerow - Associated with bank or ditch	Good	Yes	Yes	Yes	Yes	Yes	No	Yes	Yes			Nettle cover high on roadside.
DH32b	Native Species Rich Hedgerow - Associated with bank or ditch	Moderate	Yes	Yes	Yes	No	No	No	Yes	Yes			8 m gap field entrance. 2 m gap. 6 m gap. 4 m gap.



Ref.	Habitat	Condition	A1	A2	B1	B2	C1	C2	D1	D2	E1	E2	Comments
DH39	Native Species Rich Hedgerow - Associated with bank or ditch	Good	Yes	Yes	Yes	No	Yes	No	Yes	Yes			11 m gap.
DH40	Native Hedgerow	Good	Yes	Yes	Yes	No	Yes	No	Yes	Yes			3 m gap, 3 m gap, 7 m gap field entrance.
DH42	Native Species Rich Hedgerow	Good	Yes	Yes	No	Yes	Yes	No	Yes	Yes			
DH48	Native Species Rich Hedgerow	Good	Yes	Yes	No	Yes	Yes	No	Yes	Yes			
EH4	Native Hedgerow - Associated with bank or ditch	Good	Yes	No	No								
EH5	Native Hedgerow	Good	Yes	Yes	No	Yes	Yes	Yes	Yes	Yes	No	No	
EH6	Native Hedgerow	Good	Yes	Yes	No	Yes	Yes	Yes	Yes	Yes	No	No	
EH60	Native Hedgerow with trees	Moderate	Yes	Yes	Yes	No	Yes	No	Yes	Yes	No	Yes	One gap next to car park 18 m wide. One gap 6 m wide.
EH66	Native Species Rich Hedgerow	Moderate	Yes	Yes	No	No	Yes	No	Yes	Yes			
EH7	Native Hedgerow	Good	Yes	No	No								
EH8	Native Hedgerow	Good	Yes	Yes	Yes	No	Yes	Yes	Yes	Yes	No	No	Gap far north 4 m wide x2. 11 m gap. 16 m gap. 18 m gap.
FH15	Native Hedgerow	Good	Yes	Yes	No	Yes	Yes	Yes	Yes	Yes	No	No	
FH16	Native Hedgerow - Associated with bank or ditch	Good	Yes	No	No								
FH20	Native Hedgerow - Associated with bank or ditch	Good	Yes	Yes	No	Yes	Yes	Yes	Yes	Yes	No	No	
FH6	Native Hedgerow - Associated with bank or ditch	Good	Yes	Yes	Yes	No	Yes	Yes	Yes	Yes	No	No	Almost defunct hedge, along a dry ditch. One gap 2 m, two gaps 20 m.



## Appendix 7.3.4: Ditch assessment results

Ditch	Length (km)			Criteria	Condition						
Reference		Α	В	С	D	E	F	G	Н	passed	
BD1	0.307			Yes					Yes	2	Poor
BD2	0.050	Yes							Yes	2	Poor
DD1	0.330	Yes				Yes			Yes	3	Poor
DD2	0.173	Yes		Yes		Yes			Yes	4	Poor
DD3	0.474	Yes				Yes		Yes	Yes	4	Poor
DD4	0.303	Yes		Yes	Yes	Yes			Yes	5	Poor
DD5	0.136	Yes		Yes		Yes		Yes	Yes	5	Poor
DD6	0.784	Yes		Yes		Yes			Yes	4	Poor
ED1	0.325			Yes	Yes	Yes			Yes	4	Poor
ED10	0.206	Yes		Yes	Yes	Yes			Yes	5	Poor
ED11a	0.466	Yes	Yes	Yes	Yes	Yes			Yes	6	Moderate
ED11b	0.169	Yes	Yes	Yes	Yes	Yes			Yes	6	Moderate
ED2	0.368				Yes	Yes			Yes	3	Poor
ED3	0.172	Yes		Yes	Yes	Yes			Yes	5	Poor
ED4	0.100	Yes		Yes	Yes	Yes			Yes	5	Poor
ED5	0.388	Yes			Yes	Yes			Yes	4	Poor
ED6	0.117	Yes		Yes		Yes			Yes	4	Poor
ED7	0.172	Yes		Yes		Yes			Yes	4	Poor
ED8	0.416	Yes	Yes	Yes	Yes	Yes		Yes	Yes	7	Moderate
ED9	0.195	Yes	Yes	Yes	Yes	Yes			Yes	6	Moderate
FD1 (a-c)	1.710	Yes	Yes	Yes	Yes	Yes		Yes	Yes	7	Moderate
FD2	0.303	Yes		Yes		Yes		Yes	Yes	5	Poor
FD3	0.352					Yes	Yes		Yes	3	Poor
FD5	1.412	Yes	Yes		Yes	Yes			Yes	5	Poor
FD6	0.215	Yes				Yes			Yes	3	Poor
FD7	0.475	Yes				Yes			Yes	3	Poor
FD8	0.579	Yes		Yes	Yes	Yes			Yes	5	Poor
FD9	0.253					Yes			Yes	2	Poor
GD2	0.444			Yes	Yes			Yes	Yes	4	Poor
HD1	1.108								Yes	1	Poor
HD3	0.358	Yes				Yes		Yes	Yes	4	Poor
HD5b	0.217	Yes		Yes	Yes			Yes	Yes	5	Poor

#### Condition Criteria

- A) The ditch is of good water quality, with clear water (low turbidity) indicating no obvious signs of pollution.

  B) A range of emergent, submerged and floating-leaved plants are present. As a guide >10 species of emergent, floating or submerged plants present in a 20 m ditch length.
- C) There is less than 10% cover of filamentous algae and or duckweed Lemna spp. (these are signs of eutrophication).
- D) A fringe of aquatic marginal vegetation is present along more than 75% of the ditch.
   E) Physical damage is evident along less than 5% of the ditch, with examples of damage including: excessive poaching, damage from machinery use or storage, or any other damaging management activities.
- Sufficient water levels are maintained as a guide a minimum summer depth of approximately 50 cm in minor ditches and 1m in main drains.
- Less than 10% of the ditch is heavily shaded.
- There is an absence of non-native plant and animal species